

City of Grain Valley Board of Aldermen Regular Meeting Agenda

March 27, 2023

7:00 P.M.

Open to the Public

Located in the Council Chambers of City Hall 711 Main Street | Grain Valley, Missouri

ITEM I: Call to Order

- Mayor Mike Todd
- ITEM II: Roll Call
 - City Clerk Jamie Logan

ITEM III: Invocation

• Pastor Wayne Geiger of First Baptist Church

ITEM IV: Pledge of Allegiance

Alderman Rick Knox

ITEM V: Approval of Agenda

ITEM VI: Proclamations

None

ITEM VII: Public Comment

• The public is asked to please limit their comments to three (3) minutes

ITEM VIII: Consent Agenda

- March 13, 2023 Board of Aldermen Regular Meeting Minutes
- March 27, 2023 Accounts Payable

ITEM IX: Previous Business

- None
- ITEM X: New Business
 - None

ITEM XI: Presentations

None

ITEM XII: Public Hearing

• None



| ITEM XIII: Resol | utions |
|---|---|
| ITEM XIII (A) R23-29 Introduced by | A Resolution by the Board of Aldermen of the City of Grain Valley to Censure Alderman Dale Arnold |
| Alderman Tom Cleaver | To consider censure of Alderman Dale Arnold |
| ITEM XIV: Ordin | ances |
| ITEM XIV (A) B23-09 2 [№] READ | An Ordinance to Amend the Future Land Use Map in the 2014 Comprehensive Plan |
| Introduced by Alderman Shea Bass | To amend the City's Comprehensive Plan Future Land Use Map pertaining to a 11.5-acre area from Single Family to Business Park |
| ITEM XIV (B) B23-10 2 [№] READ Introduced by Alderman Tom Cleaver | An Ordinance Changing the Zoning on Approximately 4.83 Acres From District R-1 (Single Family Residential District) to R-1P (Single Family Residential District - Planned Overlay District) and change the Zoning on Approximately 11.44 Acres From District R-1 (Single Family Residential District) to District M-1P (Light Industrial - Planned Overlay District) and Approval of Preliminary Development Plan for Creekside Village 4th Plat |

To change the zoning pertaining to approximately 4.83 acres and 11.44 acres

ITEM XV: City Attorney Report

City Attorney •

ITEM XVI: **City Administrator & Staff Reports**

- Police Chief Ed Turner
- Finance Director Steven Craig
- Community Development Director Mark Trosen
- Parks & Recreation Director Shannon Davies
- City Clerk Jamie Logan

ITEM XVII: Board of Aldermen Reports & Comments

- Alderman Dale Arnold
- Alderman Shea Bass
- Alderman Tom Cleaver
- Alderman Rick Knox
- Alderman Darren Mills •
- Alderman Ryan Skinner •

ITEM XVIII: **Mayor Report**

Mayor Mike Todd •

ITEM XIX: Executive Session

- Legal Actions, Causes of Action of Litigation Pursuant to Section 610.021(1), RSMo. 1998, • as Amended
- Leasing, Purchase or Sale of Real Estate Pursuant to Section 610.021(2), RSMo. 1998, as Amended



- Hiring, Firing, Disciplining or Promoting of Employees (personnel issues), Pursuant to Section 610.021(3), RSMo. 1998, as Amended
- Sealed bids and related documents, until the bids are opened; and sealed proposals and related documents to a negotiated contract until a contract is executed, or all proposals are rejected, Pursuant to Section 610.021(12), RSMo. 1998, as Amended
- Individually Identifiable Personnel Records, Personnel Records, Performance Ratings or Records Pertaining to Employees or Applicants for Employment, Pursuant to Section 610.021(13), RSMo 1998, as Amended.

ITEM XX: Adjournment

Please Note

The next scheduled meeting of the Board of Aldermen is a Regular Meeting on April 10, 2023 at 7:00 P.M. The meeting will be in the Council Chambers of the Grain Valley City Hall. Persons requiring an accommodation to participate in the meeting should contact the City Clerk at 816.847.6211 at least 48 hours before the meeting. The City of Grain Valley is interested in effective communication for all persons. Upon request, the minutes from this meeting can be made available by calling 816.847.6211. WIENTIONALLYIEFT BLANK

Consent Agenda

WIENTIONALLYIEFT BLANK



CITY OF GRAIN VALLEY

Board of Aldermen Meeting Minutes

Regular Session

Chief Ed Turner

ITEM I: Call to Order

- The Board of Aldermen of the City of Grain Valley, Missouri, met in Regular Session on March 13, 2023, at 7:00 p.m. in the Board Chambers located at Grain Valley City Hall
- The meeting was called to order by Mayor Mike Todd

ITEM II: Roll Call

- Deputy City Clerk Khalilah Holland called roll
- Present: Arnold, Bass, Cleaver, Knox, Mills, Skinner
- Absent:

-QUORUM PRESENT-

ITEM III: Invocation

Invocation was given by Pastor Darryl Jones of Crossroads Church

ITEM IV: Pledge of Allegiance

The Pledge of Allegiance was led by Alderman Tom Cleaver

ITEM V: Approval of Agenda

None

ITEM VI: Proclamations

None

ITEM VII: Public Comment

None •

•

ITEM VIII: Consent Agenda

- February 27, 2023 Board of Aldermen Regular Meeting Minutes
- March 13, 2023 Accounts Payable •
- Alderman Skinner made a Motion to Accept the Consent Agenda
 - The Motion was Seconded by Alderman Knox
 - No discussion
- Motion to Approve the Consent Agenda was voted on with the following voice vote:
 - Aye: Arnold, Bass, Cleaver, Knox, Mills, Skinner
 - Nav:
 - Abstain:

-Motion Approved: 6-0-

ITEM IX: Previous Business

None

ELECTED OFFICIALS ABSENT ELECTED OFFICIALS PRESENT STAFF OFFICIALS PRESENT Mayor Mike Todd City Administrator Ken Murphy Alderman Dale Arnold Deputy City Administrator Theresa Osenbaugh Alderman Shea Bass Alderman Tom Cleaver Finance Director Steven Craig Alderman Rick Knox Parks and Recreation Director Shannon Davies Alderman Darren Mills Community Development Director Mark Trosen Alderman Ryan Skinner Deputy City Clerk Khalilah Holland City Attorney Joe Lauber



CITY OF GRAIN VALLEY

Board of Aldermen Meeting Minutes Regular Session

ITEM X: New Business

- The Grain Valley Fair Association requested permission to sell liquor (Beer Garden at the Pavilion) on City property at the Grain Valley Fair September 8-9, 2023
- Mayor Todd introduced the request to the Board of Aldermen to allow the sale of alcohol on city property. MO Country will be vendor who will operate the beer garden. To apply for a liquor license, the vendor must obtain permission from the landowner. The request to approve the liquor license will be at a future meeting. Justin Tyson and Jayci Stratton attended the meeting on behalf of the Grain Valley Fair Association. The operation of the beer garden will include a fenced off area with signage and two off-duty officers paid by the fair association.
 - Alderman Bass made a Motion to allow liquor sales on City property for the Grain Valley Fair Beer Garden
 - The Motion was Seconded by Alderman Knox
 - No discussion
 - Motion to allow liquor sales on city property (pavilion) for the Grain Valley Fair Beer Garden was voted on with the following voice vote:
 - Aye: Arnold, Bass, Cleaver, Knox, Mills, Skinner
 - o Nay:
 - o Abstain:

-Motion Approved: 6-0-

- Discussion and possible action regarding discipline of an Alderman
 - The Board held a discussion related to possible interference of Alderman Arnold related to his phone call to the Jackson County Election Board (JCEB) in connection to a lawsuit filed by the city against the JCEB.
 - Mayor Todd asked Alderman Arnold if he did indeed call the JCEB. Alderman Arnold confirmed he called the JCEB.
 - Mayor Todd asked Alderman Arnold when he called the JCEB. Alderman Arnold stated he called them one or two mornings after the findings of the judgement on the case.
 - Mayor Todd asked Alderman Arnold if that was before the city attorney had updated the elected officials on the status of the case. Alderman Arnold stated he did not think so.
 - Mayor Todd asked Alderman Arnold what items he discussed with the JCEB. Alderman Arnold stated he asked them what their side of the situation was. Alderman Arnold stated he gave them nothing from the city's side. Alderman Arnold stated he explained to his legal representative, Mr. James Bowers what occurred. According to Alderman Arnold, Mr. Bowers, does not see anything he had done was inappropriate.

| ELECTED OFFICIALS PRESENT | ELECTED OFFICIALS ABSENT | STAFF OFFICIALS PRESENT |
|---------------------------|--------------------------|--|
| Mayor Mike Todd | | City Administrator Ken Murphy |
| Alderman Dale Arnold | | Deputy City Administrator Theresa Osenbaugh |
| Alderman Shea Bass | | Chief Ed Turner |
| Alderman Tom Cleaver | | Finance Director Steven Craig |
| Alderman Rick Knox | | Parks and Recreation Director Shannon Davies |
| Alderman Darren Mills | | Community Development Director Mark Trosen |
| Alderman Ryan Skinner | | Deputy City Clerk Khalilah Holland |
| | | City Attorney Joe Lauber |



- Mayor Todd asked how Alderman Arnold introduced himself to the election board. Alderman Arnold stated he gave full disclosure of who he was and his title.
- Mayor Todd asked Alderman Arnold if he had discussed with anyone the vote that occurred in the (January 9, 2023) executive session. Alderman Arnold stated the vote would be a matter of public information 72 hours after the vote was taken.
- City Attorney Lauber stated the 72-hour rule of a closed session vote only applies to an employee matter.
- Alderman Mills asked Alderman Arnold if he had disclosed the (January 9, 2023) executive session vote. Alderman Arnold said he thought the information was public information. Alderman Mills followed up and asked when the information was disclosed, the estimated time it was disclosed and to whom the information was disclosed to. Alderman Arnold wasn't sure of the time, couldn't give an estimated time, and wasn't sure if he did disclose the information.
- Alderman Knox addressed Alderman Arnold in regard to not being sure if he disclosed the information. Alderman Knox stated Chuck Johnston posted on social media that Alderman Arnold voted against the (January 9, 2023) executive session motion and the only way Mr. Johnston would have known it would have been coming from Alderman Arnold. Alderman Arnold replied that may have been, he had no malice intent, and was told by his legal representation he hadn't violated anything on these topics and the vote. Alderman Arnold stated if the Board takes offense; he apologizes. Alderman Arnold stated it was his job as an Alderman to fact find information to help him make his decisions as the city moves forward.
 - Alderman Skinner asked Alderman Arnold if he told Mr. Johnston the vote the Board took during the (January 9, 2023) executive session. Alderman Arnold's response was it may have come up in conversation and the information was available 72 hours after the vote was taken. Alderman Arnold stated it may have been an error in his understanding.
- Alderman Skinner requested Mr. Lauber to clarify the 72-hour window to disclose an executive session vote. Mr. Lauber stated the 72-hour disclosure is strictly related to personnel matters, such as notifying the employee of a matter, and making available to the public a vote within 72 hours. Mr. Lauber explained under the Sunshine Law there are other executive session items that may be disclosed, such as, negotiating terms of a contract, and the actions on that contract are made available to the public after the contract has been signed by both parties. Mr. Lauber stated this matter being discussed was a matter of litigation by the city when Alderman Arnold called the opposing party (JCEB) prior to receiving information from the city attorney firm and at that time the city had the possibility to appeal the decision that had been made. Mr. Lauber stated there is no 72-hour rule in respect to the issue being discussed. To release the details of the (June 9,

ELECTED OFFICIALS PRESENT Mayor Mike Todd Alderman Dale Arnold Alderman Shea Bass Alderman Tom Cleaver Alderman Rick Knox Alderman Darren Mills Alderman Ryan Skinner ELECTED OFFICIALS ABSENT



2023) executive session vote regarding the litigation, it would have required the permission by the Board of Aldermen.

- Alderman Arnold declared he didn't state to Mr. Johnston he voted against the motion but that stated he wasn't in favor of the (January 9, 2023) executive session vote and Mr. Johnston may have assumed he voted against, and Alderman Arnold doesn't remember stating it his vote specifically.
- Alderman Cleaver stated it sounds like private information was divulged from the private closed executive session.
- Alderman Mills stated not only was the executive session information released but it was also put on social media. Alderman Mills asked Alderman Arnold if this was the first time he has released information or has anyone ever advised Alderman Arnold about discussing private information from an executive session. Alderman Arnold answered no.
- Alderman Knox ask Alderman Arnold why the phone call to the JCEB was made as opposed to calling staff or the city's legal team. Alderman Arnold replied it was a fact-finding phone call. Alderman Arnold didn't think it would be a problem because the case had been ruled on. Alderman Arnold wasn't aware of a time lag for an appeal. Alderman Arnold stated a phone call had been made to city staff and states he hadn't received a call until two days after.
- Alderman Skinner asked Alderman Arnold if he had talked to anyone else on the Board about it. Alderman Arnold response was no, and it was one of those things he didn't think there was a problem with it. Alderman Arnold was doing what he thought he could do as an Alderman to find information to make the best decision for the citizens who had elected him.
- Mayor Todd asked Mr. Lauber when an email was sent out by his staff regarding the litigation decision. After researching his records during the meeting, Mr. Lauber stated the judge signed the order on February 14, 2023. Mr. Lauber received an email regarding the order on February 14th at 4:41 pm, Mr. Lauber called the evening of the 14th to inform Mr. Murphy, an email was sent from Lauber's firm to the City Administrator and Deputy City Administrator on the 15th at 1:15 pm. Alderman Arnold stated the email was forward to the Board on the 16th at 11:15 am.
- Mr. Lauber clarified a previous question during the discussion by Aldermen Skinner. Mr. Lauber stated in respect to litigation matters – "legal actions, causes of action or litigation involving a public governmental body", the Sunshine law says, "any minutes, vote or settlement agreement relating to legal actions, causes of action or litigation involving a public governmental body...shall be made public upon final disposition of the matter..." Mr. Lauber stated at the time an email was sent by the city's law firm the city had up to 30 days from the date the order was issued to make a decision about whether or not to appeal it. Mr. Lauber voiced the litigation matter was not final when the information was made public.

| ELECTED OFFICIALS PRESENT | ELECTED OFFICIALS ABSENT | STAFF OFFICIALS PRESENT |
|---------------------------|--------------------------|--|
| Mayor Mike Todd | | City Administrator Ken Murphy |
| Alderman Dale Arnold | | Deputy City Administrator Theresa Osenbaugh |
| Alderman Shea Bass | | Chief Ed Turner |
| Alderman Tom Cleaver | | Finance Director Steven Craig |
| Alderman Rick Knox | | Parks and Recreation Director Shannon Davies |
| Alderman Darren Mills | | Community Development Director Mark Trosen |
| Alderman Ryan Skinner | | Deputy City Clerk Khalilah Holland |
| | | City Attorney Joe Lauber |



- Alderman Mills asked Alderman Arnold why hadn't talked to the city attorney about the matter. Alderman Arnold answered Mr. Lauber has told Aldermen Arnold he's not lawyer for the Aldermen, he's the city's lawyer and represents the city and doesn't represent the Aldermen; so, Alderman Arnold sought his own lawyer.
- Alderman Skinner asked Alderman Arnold when he had the conversation with Mr. Johnston to express his viewpoint. Alderman Arnold answered he wouldn't be able to tell Alderman Skinner when as they talk on occasion so what day he couldn't say. Alderman Skinner followed up and asked if it was before he called the county and Alderman Arnold stated no it was after he made the call. Alderman Skinner confirmed with Alderman Arnold it was after his call to the JCEB but Alderman Arnold said he couldn't be for sure.
- Alderman Cleaver's stated again his concern was private information was divulged from a private vote and appears on social media. To Alderman Cleaver, it was a bigger concern to him executive session information was made public.
- Alderman Skinner stated the person (Mr. Johnston) being discussed has a proven track record of releasing information so if the information got to him, he would not have had a problem disclosing the information. Alderman Skinner stated what bothers him is the Board is discussing a person who was censured less than a year ago for disclosing executive session information. Alderman Skinner stated he did not have a conversation with Mr. Johnston so he had to get the information for somebody. Alderman Arnold stated it was an assumption on Mr. Johnston's part.
- Alderman Knox stated it was a pretty good assumption on Mr. Johnston's part when he posted on social media that Alderman Arnold was the only one who voted against the litigation matter. Alderman Arnold replied it may have been.
- Alderman Mills stated Alderman Arnold's responses were a simple matter of fact 0 instead of a given fact. Alderman Mills asked if Alderman Arnold was advised to answer in such a way. Alderman Arnold stated he did not want to get into a long debate about the discussion he had with his attorney. Alderman Mills asked if Alderman Arnold thought he had crossed a line. Alderman Arnold had concerns he had crossed a line, so he spoke to his attorney, and he provided advice as a 20-year municipal lawyer. Alderman Mills asked Alderman Arnold if this is the first time, he's crossed the line. Alderman Arnold answered as far as he knew. Alderman Mills reminded Alderman Arnold about blocking people from his Alderman page. Alderman Arnold stated he doesn't have an Alderman page. Alderman Arnold believes the incident Alderman Mills was referring to was an Ward I Alderman page. Alderman Arnold stated he does not administer the page. Alderman Arnold admitted he blocked some people because the conversation went to a negative side. Alderman Arnold said he was not in violation of any political rule because it wasn't his page, and he doesn't manage the page.

ELECTED OFFICIALS PRESENT Mayor Mike Todd Alderman Dale Arnold Alderman Shea Bass Alderman Tom Cleaver Alderman Rick Knox Alderman Darren Mills Alderman Ryan Skinner **ELECTED OFFICIALS ABSENT**



- Alderman Skinner and Alderman Mills disagreed with Alderman Arnold's opinion he was not in violation by turning the comments off. Alderman Skinner stated Alderman Arnold was acting in his capacity as an Alderman and he was commenting as an Alderman and when the comments became negative Alderman Skinner states when Alderman Arnold turned off the comments and did not allow the public to disagree with Alderman Arnold it took a way everyone's first amendment rights and stated Alderman Arnold can't do that. Alderman Skinner asked if people could disagree with Alderman Arnold. Alderman Arnold stated people can disagree with him. Alderman Arnold stated he intended the post to not allow public comments from the very beginning. Alderman Arnold stated it was intended to be an informational post for the people in Ward I. Alderman Skinner stated Alderman Arnold was posting about a vote that was taken and his disagreement with the rest of the Board. Alderman Skinner stated he couldn't even comment or respond because Alderman Arnold turned the comments off and violated his first amendment right by not being able to defend his viewpoint.
- Alderman Mills stated to the Board there's a pattern with Alderman Arnold.
- Alderman Mills reminded Alderman Arnold about a disagreement the two had about how Alderman Arnold treated a registered voter, Mr. Shafer.
- Alderman Bass asked Alderman Arnold questions for clarity of the timeline of the 0 events being discussed. There was a decision made in the JCEB lawsuit and the decision was given at some point to the Board by the city's attorney firm. Alderman Bass asked Alderman Arnold when he made the call to the JCEB; if it was between the decision being made and when the Board found out about the decision officially by the proper channels through the city attorney's firm. Alderman Arnold could not confirm when he made the call. Alderman Arnold said the case findings came out on case net and states he made a couple of calls to the City Administrator and Deputy City Administrator, left a message and received a message back from Mr. Murphy that they would be sending out some information. Alderman Arnold said the information may have been out, but he hadn't read it at that point. Alderman Bass asked Alderman Arnold when he made the call was he aware there was a possible avenue for the city to appeal. Alderman Arnold didn't know there was an appeal process, and he thought the case was complete. Alderman Arnold followed up and said he was not listed as a litigate on the case and according to Alderman Arnold he could have had a conversation with the JCEB before the case was finalized and Alderman Arnold stated it wouldn't have violated anything as far as attorney client privilege and clients can sometimes settle matters outside of attorneys but it wasn't his intent to settle the matter but a fact finding of some of the information he read on case.net and what was the other side (JCEB) of some of the issues. Alderman Bass asked was there a reason he identified himself as an Alderman. Alderman Arnold stated he was being honest with who he was and not to be sneak to have

ELECTED OFFICIALS PRESENT Mayor Mike Todd Alderman Dale Arnold Alderman Shea Bass Alderman Tom Cleaver Alderman Rick Knox Alderman Darren Mills Alderman Ryan Skinner **ELECTED OFFICIALS ABSENT**



the JCEB give him information. Alderman Arnold thought he was doing everything proper when the call took place. Alderman Bass asked Alderman Arnold if there was any specific information he was seeking, and Alderman Bass expressed he didn't understand the purpose of the phone call. Alderman Arnold responded some of the litigation referred to communication by the JCEB and the city prior to the lawsuit and Alderman Arnold called to clarify what the communication had been. Alderman Bass stated he doesn't agree or believe that Alderman Arnold contacting the JCEB before talking with city staff was in the best interest of the citizens that had elected Alderman Arnold.

- Alderman Mills tried to clarify with Alderman Arnold if his call was before the Board had received an email from staff. Alderman Arnold stated he couldn't answer for sure and Alderman Arnold said the email may have come out before he made the call to the JCEB.
- Alderman Knox stated his concern was Alderman Arnold discussing confidential information from executive session; its not information to be shared.
- Alderman Skinner focused his attention on the conversation Alderman Arnold had with Mr. Johnston about the vote taken in executive session. Alderman Skinner asked Alderman Arnold to explain the conversation he had with Mr. Johnston. Alderman Arnold recollection of the conversation was that he wasn't in favor of the vote. Alderman Arnold said Mr. Johnston may have taken what Alderman Arnold's vote was and most likely the conversation took place after the case was complete.
- Alderman Knox asked Alderman Arnold why he discussed the vote with Mr. Johnston. Alderman Arnold said because it affected Mr. Johnston.
- Alderman Skinner asked Alderman Arnold what's more important the city or Mr. Johnston. Alderman Arnold stated the city. Alderman Skinner asked Aldermen Arnold who took the vote Alderman Arnold wasn't in favor of. Alderman Arnold answered it was the Board. Alderman Skinner reminded Alderman Arnold of a previous conversation they had about moving forward as a Board even if the Alderman lost a vote and before a vote is made the Alderman have an opportunity to agree, disagree or plead a case but once a decision is made the Board moves forward collectively.
- Mayor Todd confirmed with Mr. Lauber what options the Board has for taking action against Alderman Arnold
 - Take no action and the Board could vote on the action during the meeting.
 - Informal verbal censure based on the meeting discussion and the Board could vote on the action during the meeting.
 - Mid-formal written censure document prepared by Mr. Lauber's firm could be presented at a future meeting.
 - Formal discipline of an impeachment hearing. Mr. Lauber explained an elected official would have a property right in retaining their term and

| ELECTED OFFICIALS PRESENT | ELECTED OFFICIALS ABSENT | STAFF OFFICIALS PRESENT |
|---------------------------|--------------------------|--|
| Mayor Mike Todd | | City Administrator Ken Murphy |
| Alderman Dale Arnold | | Deputy City Administrator Theresa Osenbaugh |
| Alderman Shea Bass | | Chief Ed Turner |
| Alderman Tom Cleaver | | Finance Director Steven Craig |
| Alderman Rick Knox | | Parks and Recreation Director Shannon Davies |
| Alderman Darren Mills | | Community Development Director Mark Trosen |
| Alderman Ryan Skinner | | Deputy City Clerk Khalilah Holland |
| | | City Attorney Joe Lauber |



protect the voter's intent for the elected official to serve their term. To extinguish a term earlier than the full term the Board would go through a full hearing. Mr. Lauber explained to the Board what the process would entail.

- Alderman Arnold stated it was not his intent to do harm to the Board, sought the mercy of the Board and their interpretation of what had occurred, explained he did not have any malice in mind when the phone call was made to the JCEB.
- Alderman Skinner stated he was more concerned about Alderman Arnold's conversation with Mr. Johnston in conjunction with his contact with the JCEB and both of those actions are in disagreement with the Board.
- Alderman Skinner made a Motion for a written censure of Alderman Arnold be prepared
- The Motion was Seconded by Alderman Knox
 - Mr. Lauber clarified a motion for written censure would be direction from the Board to Staff to create a document with the facts discussed, the document would be reviewed by the Board, the Board would then consider a vote to adopt the document
 - Alderman Knox stated despite his disappointment of Alderman Arnold disclosing executive session information, Alderman Knox would give Alderman Arnold the benefit of the doubt and not call for an impeachment
- Motion to approve a written censure of Alderman Arnold be prepared for the next meeting was voted on with the following voice vote:
 - o Aye: Bass, Cleaver, Knox, Mills, Skinner
 - o Nay: Arnold
 - Abstain:

-Motion Approved: 5-1-

ITEM XI: Presentations

- Marshall Allen from Confluence presented to the Board an overview of the citizen survey completed for the Comprehensive Plan & the Parks and Recreation Master Plan.
 - Mr. Allen stated the random sampling of surveys produced 432 responses. The goal was 400 responses.
 - The overall takeaways from the survey were:
 - General concern over traffic congestion and roadway capacity
 - Support for improving existing parks and recreation facilities/amenities
 - Need for walking and hiking trails
 - o Desire for an indoor aquatic center
 - Need for adult fitness and wellness programs/community events
 - Bicycle infrastructure should be used to connect schools, parks and recreation facilities/trails, north and south sides of the community
 - Residents want safer and more walkable streets

ELECTED OFFICIALS PRESENT Mayor Mike Todd Alderman Dale Arnold Alderman Shea Bass Alderman Tom Cleaver Alderman Rick Knox Alderman Darren Mills Alderman Ryan Skinner ELECTED OFFICIALS ABSENT



- Housing diversity not a high-priority item (diversity within neighborhoods/building)
- Mr. Allen explained the next steps:
 - o Input review meeting with Steering Committee on April 5th
 - Draft Plan over the summer
 - Final Draft Plan and Adoption by the end of the year
- Alderman Cleaver requested clarification on citizens concern of traffic safety. Mr. Allen stated it was the amount of traffic and the proximity to traffic as it relates to sidewalks being close to traffic. Mayor Todd added traffic safety could be the lack of sidewalks in certain neighborhoods in the city. Alderman Skinner added traffic safety may include crosswalks, signage at intersections.

ITEM XII: Public Hearing

-Mayor Todd opened the public hearings for JAC'D LLC requesting an amendment to the City's Comprehensive Future Land Use Map and a change of zoning from District R-1 (Single Family Residential) to District R-1P (Single Family Residential – Planned Overlay District) and from R-1 (Single Family Residential) to M-1P (Light Industrial – Planned Overlay District at 7:55 PM –

- Mr. Trosen clarified the Amendment to Comprehensive Plan Future Land Use Map Creekside Village 4th Plat and the Rezoning and Preliminary Development Plan – Creekside Village 4th Plat were advertised as two separate public hearings.
- Mr. Trosen informed the Board the applicants representative Steve Wargar is present representing the property owner JAC'D LLC; Colby Vifquain is representing ICON which is a grading and construction company located in Grain Valley on Harris Street; and David Smith is representing Tandem Paving which is located in Blue Springs.
 - ICON and Tandem have discussed relocating their businesses to this location if the request and comprehensive plan future land use map amendment is approved.
- Mr. Trosen reported the city's comprehensive plan was approved in 2014 and by various ordinance changes the land use map has been amended by property owners and applicants in the past. The comprehensive plan contains the preferred land use plan presenting a vision of how the community will grow in the future. The preferred land use map is in the Board packet.
- Mr. Trosen stated the area being addressed is approximately 16 acres to the north of Creekside Village; the proposed map amendment consists of 12 acres; which is the northern part of the 16 acres; an exhibit was included in the Board packet that distinguishes the 12 acres change in the preferred land use to Business Park
- Mr. Trosen informed the Board that the city's zoning regulations address the process to amend the Comprehensive Plan Future Land Use Map.

| ELECTED OFFICIALS PRESENT | ELECTED OFFICIALS ABSENT | STAFF OFFICIALS PRESENT |
|---------------------------|--------------------------|--|
| Mayor Mike Todd | | City Administrator Ken Murphy |
| Alderman Dale Arnold | | Deputy City Administrator Theresa Osenbaugh |
| Alderman Shea Bass | | Chief Ed Turner |
| Alderman Tom Cleaver | | Finance Director Steven Craig |
| Alderman Rick Knox | | Parks and Recreation Director Shannon Davies |
| Alderman Darren Mills | | Community Development Director Mark Trosen |
| Alderman Ryan Skinner | | Deputy City Clerk Khalilah Holland |
| | | City Attorney Joe Lauber |



- Whether events after the Comprehensive Plan adoption have change the character and/or condition of the area to make the application acceptable.
 - Since the adoption of the Comprehensive Plan, the Federal Emergency Management Agency (FEMA) has studied this area and issued new FEMA maps in 2017. In the general area of the proposed map amendment, there is an area designated as Floodway which discourages any development within its boundaries. Another area shown is the 100year flood area or floodway fringe, which permits development as long as the lowest basement floor elevation is one foot above the base flood elevation. Local governments frown on single family development occurring in this area but are encouraged when private investment in retail/office/industrial buildings are proposed.
- Whether the change is consistent with the goals and policies of the plan.
 - The goals and policies of the types of businesses in the Business Park are to create jobs and provide an additional base of property and sales tax revenue. The proposed map amendment to Business Park promotes these goals and policies more than single family residential in the Comprehensive Plan.
- Whether the public services and utilities are adequate to serve the proposed land use in the map amendment.
 - The property owner's development plan illustrates a private asphalt driveway to serve the four commercial buildings. The property owner will also install sanitary sewer and water extensions to serve this property and adjoining proposed lots. The property owner will construct the necessary stormwater management facilities, gas, communication, and electric service extensions required to serve the site.
 - The impacts of the potential costs and benefits derived by the community or area by the proposed change.
 - This site has not been developed since the original Creekside Village was platted and constructed in 2007. The benefits outweigh the costs for the city since there will be revenue from property taxes and job creation whereas the new infrastructure will be installed by the developer and there should be little maintenance for several years. Other City services to be provided are snow removal and police protection.
- Mr. Trosen stated public notice was given in the Examiner regarding both public hearings.
- Mr. Trosen stated the Planning and Zoning Commission held a public hearing on February 8, 2023, for the amendment to the Comprehensive Plan Future Land Use Map. The Commission voted unanimously to recommend approval to the Board of Aldermen.
- Mr. Trosen stated staff recommends approval to amend the Preferred Land Use Map in the City's Comprehensive Plan.

| ELECTED OFFICIALS PRESENT | ELECTED OFFICIALS ABSENT | STAFF OFFICIALS PRESENT |
|---------------------------|--------------------------|--|
| Mayor Mike Todd | | City Administrator Ken Murphy |
| Alderman Dale Arnold | | Deputy City Administrator Theresa Osenbaugh |
| Alderman Shea Bass | | Chief Ed Turner |
| Alderman Tom Cleaver | | Finance Director Steven Craig |
| Alderman Rick Knox | | Parks and Recreation Director Shannon Davies |
| Alderman Darren Mills | | Community Development Director Mark Trosen |
| Alderman Ryan Skinner | | Deputy City Clerk Khalilah Holland |
| | | City Attorney Joe Lauber |



- Mr. Trosen transition to the rezoning and preliminary development plan of Creekside Village 4th Plat and referenced an exhibit in the Board packet; a change of zoning from District R-1 (Single Family Residential) to District R-1p (Single Family Residential District – Planned Overlay District) and change of zoning on approximately 12 acres from District R-1 (Single Family Residential) to District M-1p (light Industrial) planned overlay district and would include the approval of a preliminary development plan for Creek Side Village 4th Plat.
- Mr. Trosen referenced the staff report regarding Creekside Village to the south was
 platted in 2007 and zoned R-1p (Single Family Residential District-Planned Overlay
 District). The average dimension of the single family lots in this Creekside Village plat
 are 32 feet wide and 76 feet deep or 2,432 square feet. This plat also included private
 alley so that lots could access rear entry garages. The private alleys are the
 responsibility of the Creekside Homeowner Association.
- Mr. Trosen stated Creekside Village 3rd Plat was recorded on October 12, 2022. This
 plat covered the 16 acres Mr. Trosen was referencing earlier that created three lots and
 tract A. The area encompasses the proposed Creekside Village 4th Plat that will contain
 the proposed 51 single family lots in the R-1p area and the one light industrial lot
 containing four buildings that would be zoned M-1p (Light Industrial) planned overlay
 district. Once Creekside Village 4th Plat is recorded, then Creekside Village 3rd Plat will
 be vacated.
- Mr. Trosen stated the applicant has filed an application as a planned overlay district. The purpose of the planned overlay district is to provide some flexibility and provide latitude and location of buildings, structures, open spaces, parking, roads, drives, and variations in setbacks and yard requirements.
- Mr. Trosen stated in reviewing the proposed preliminary development plan for the R-1p single family residential:
 - The development will consist of 51 single family lots. The dimensions of the lot are 32 feet wide and 80 feet deep and 2,560 square feet. In District R-1, the minimum lot width is 65 feet, the minimum lot depth is 100 feet, and the minimum lot area is 7,000 square feet. The applicant is requesting flexibility in yard requirements. These lots are similar to the lots platted now.
 - The applicant is requesting variation in setback requirements. In District R-1, the front yard setback requirement is 25 feet, the rear yard setback is 30 feet, and the side yard setback is 8 feet. The applicant is requesting that the front and rear yard setbacks be 20 feet and the side yard setbacks be 3 feet.
 - The single-family houses will be 1,350 square feet more or less, which exceeds the city's minimum requirement in district R-1 of 1,100 square feet.
 - The development proposes the extension of NE Wolf Creek Road and NE Deer Creek Road to city standards.
 - The residential area will be developed in phases will consist approximately 32 units in phase one and 19 units in phase two.

| ELECTED OFFICIALS PRESENT | ELECTED OFFICIALS ABSENT | STAFF OFFICIALS PRESENT |
|---------------------------|--------------------------|--|
| Mayor Mike Todd | | City Administrator Ken Murphy |
| Alderman Dale Arnold | | Deputy City Administrator Theresa Osenbaugh |
| Alderman Shea Bass | | Chief Ed Turner |
| Alderman Tom Cleaver | | Finance Director Steven Craig |
| Alderman Rick Knox | | Parks and Recreation Director Shannon Davies |
| Alderman Darren Mills | | Community Development Director Mark Trosen |
| Alderman Ryan Skinner | | Deputy City Clerk Khalilah Holland |
| | | City Attorney Joe Lauber |



- The development does not propose alleys as the previous Creekside Village does.
- The private pocket park will be maintained by the Homeowners Association and may include an amenity such as a gazebo or benches.
- Mr. Trosen provided in the Board packet an aerial map of the M-1 Light Industrial Planned Overlay District
 - The site has a floodplain and floodway designation. An application is being made for a CLOMRF (Conditional Letter of Map Revision for Fill) to remove the floodplain designation by placing fill on the site per FEMA regulations. The area will be filled outside the floodway to an elevation 1 foot above the base floodplain elevation.
 - The large existing pond was a borrow area for neighboring development fill. This pond will be filled and eliminated.
 - The existing detention was designed for the entire development including the Creekside Village to the south and will be maintained in place.
 - There are wetlands designated on the site. The wetlands will be preserved or mitigated per Corp of Engineers requirements.
 - The development will consist of four buildings. Each building will be 11,200 square feet.
 - An asphalt driveway will provide access to the buildings from Seymour Road. There will be no access from the residential street.
 - The ordinance requires the Planned District to be permanently screened. The applicant proposes a six (6) feet tall solid fence installed and ornamental screening of landscaping as shown on the development plan.
- Mr. Trosen stated the change of zoning to District R-1p and proposed development plan for single-family residential development would be compatible and very similar to the development of Creekside Village to the south. The change of zoning to M-1p and proposed development plan would be appropriate given this site is in the designated floodplain and significant investment is needed to develop the property. This investment will yield a benefit to the city in property taxes and jobs instead of vacant ground. Staff recommend approval of the zoning request and the preliminary development plan for Creekside Village 4th Plat.
- Mr. Trosen reported the Planning & Zoning Commission on February 8, 2023, and unanimously recommended approval to the Board.
- Alderman Cleaver confirmed with Mr. Trosen there was not going to be any truck traffic through the neighborhood and it would flow through the commercial property.
- Mayor Todd confirmed the paving trucks will be kept on the commercial property.
- Mayor Todd confirmed if noise issues were considered. Mr. Trosen stated the ordinance doesn't define a decimal level for noise but if there was a noise issue it would become a nuisance violation.

ELECTED OFFICIALS PRESENTELEMayor Mike ToddAlderman Dale ArnoldAlderman Dale ArnoldAlderman Shea BassAlderman Tom CleaverAlderman Rick KnoxAlderman Darren MillsAlderman Ryan Skinner

ELECTED OFFICIALS ABSENT



- The applicant Steve Warger of Warger Associates 6127 NW Pine Ridge Circle Parkville, Missouri addressed the Board.
 - Mr. Warger reported the development was office and warehouse storage of the equipment.
 - Mr. Warger confirmed there will be a six-foot fence. Mr. Wager stated two of the four buildings will be occupied by the excavating and paving companies. There is flexibility of occupancy with the other buildings.
 - Mr. Warger anticipates the housing units will be owner occupied.
 - Mr. Warger stated the houses will match in width and depth with front entry off the street and not use an alley. Mr. Wagner stated he's spoken with the president of the HOA to dedicate the extra footage so they can have their full width alleys.
 - Alderman Skinner asked if the housing development would be an extension of the existing neighborhood and HOA. Mr. Wagner explained it would be a separate HOA. The developers HOA would be part maintenance of the detention area and the pocket park since it would be shared with the existing neighborhood.
 - Alderman Skinner asked if the new neighborhood would be accessed through the existing neighborhood. Mr. Warger explained part of the access would be from the existing neighborhood but there's access to the new neighborhood off of Seymour from Wolf Creek.
 - Alderman Skinner asked if the lots were in a flood zone. Mr. Wagner explained an application has been submitted to FEMA for the wetland determinations and mitigation with the conditional letter of map revision based on the fill of the detention which would move the flood zone/flood plain away and eliminate the existing designation.
 - Mayor Todd asked if Mr. Wagner foresaw the fill being completed before the houses are being constructed. Mr. Wagner stated the pond fill and housing construction being completed simultaneously.
 - Mr. Trosen confirmed for Alderman Skinner the initial plot of land was all zoned single family and the proposed four commercial buildings were initially zoned single family in a flood zone as a possible oversight.
 - Alderman Skinner asked if the city has received any other proposals from other developers to make the land all single family. Mr. Trosen explained the previous property owner submitted for three large housing lots and the rest of the land was in the floodway. The previous property owner was not able to sell the lots.
 - Alderman Skinner asked Mr. Wagner about the pricing of the houses. Mr.
 Wagner estimates the pricing to be in the mid to upper \$200,000.
 - Mayor Todd opened the floor to citizens for comment at 8:19 PM for the Amendment of the Future Land Use Map-
- None

| ELECTED OFFICIALS PRESENT | ELECTED OFFICIALS ABSENT | STAFF OFFICIALS PRESENT |
|---------------------------|--------------------------|--|
| Mayor Mike Todd | | City Administrator Ken Murphy |
| Alderman Dale Arnold | | Deputy City Administrator Theresa Osenbaugh |
| Alderman Shea Bass | | Chief Ed Turner |
| Alderman Tom Cleaver | | Finance Director Steven Craig |
| Alderman Rick Knox | | Parks and Recreation Director Shannon Davies |
| Alderman Darren Mills | | Community Development Director Mark Trosen |
| Alderman Ryan Skinner | | Deputy City Clerk Khalilah Holland |
| | | City Attorney Joe Lauber |



- Mayor Todd closed the public hearing for JAC'D LLC requesting an amendment to the City's Comprehensive Future Land Use Map at 8:19 PM-

-Mayor Todd opened the public hearing changing the zoning from District R-1 (Single Family Residential) to District R-1P (Single Family Residential – Planned Overlay District) and from R-1 (Single Family Residential) to M-1P (Light Industrial – Planned Overlay District at 8:19 PM

- Mayor Todd opened the floor to citizens for comment at 8:19 PM for the change of zoning from District R-1 (Single Family Residential) to District R-1P (Single Family Residential – Planned Overlay District) and from R-1 (Single Family Residential) to M-1P (Light Industrial – Planned Overlay District-

None

ITEM XIII: Resolutions

Resolution No. R23-25 A Resolution by the Board of Aldermen of the City of Grain Valley, Missouri Authorizing the City Administrator to Enter Into an Agreement With Utility Service Company, Inc. to Provide Maintenance for City Owned Water Tanks and Tower

- Alderman Mills moved to approve Resolution No. R23-25
- The Motion was Seconded by Alderman Bass
 - Mr. Murphy explained this is the company the city has used for a number of years for the maintenance of the water tanks and tower and staff recommends to continue the relationship with the company.
- Motion to approve Resolution No. R23-25 was voted upon with the following voice vote:
 - Aye: Arnold, Bass, Cleaver, Knox, Mills, Skinner
 - Nay:
 Abstain:

-Resolution No. R23-25 Approved: 6-0-

Resolution No. R23-26 A Resolution by the Board of Aldermen of the City of Grain Valley Authorizing the City Administrator to Enter Into an Agreement With Civic Review

- Alderman Skinner moved to approve Resolution No. R23-26
- The Motion was Seconded by Alderman Cleaver
 - Mr. Murphy explained Civic Review is the platform the city uses for online permitting and occupational license. A goal of the strategic plan is to give citizens and the public more technology options for conducting business with the city. The

| ELECTED OFFICIALS PRESENT | ELECTED OFFICIALS ABSENT | STAFF OFFICIALS PRESENT |
|---------------------------|--------------------------|--|
| Mayor Mike Todd | | City Administrator Ken Murphy |
| Alderman Dale Arnold | | Deputy City Administrator Theresa Osenbaugh |
| Alderman Shea Bass | | Chief Ed Turner |
| Alderman Tom Cleaver | | Finance Director Steven Craig |
| Alderman Rick Knox | | Parks and Recreation Director Shannon Davies |
| Alderman Darren Mills | | Community Development Director Mark Trosen |
| Alderman Ryan Skinner | | Deputy City Clerk Khalilah Holland |
| - | | City Attorney Joe Lauber |



CITY OF GRAIN VALLEY Board of Aldermen Meeting Minutes

resolution would be a renewal of the agreement.

- Motion to approve Resolution No. R23-26 was voted upon with the following voice vote:
 - o Aye: Arnold, Bass, Cleaver, Knox, Mills, Skinner
 - Nay:
 - o Abstain:

-Resolution No. R23-26 Approved: 6-0-

Resolution No. R23-27 A Resolution by the Board of Aldermen of the City of Grain Valley Authorizing the City Administrator to Execute an Agreement With Jackson County, Missouri for the Distribution of Combat Funds of \$85,867.00 for the 2023 Fiscal Year

- Alderman Arnold moved to approve Resolution No. R23-27
- The Motion was Seconded by Alderman Knox
 - Mr. Murphy explained this is an annual agreement to accept funds from COMBAT. The proceeds come from the anti-drug sales tax and covers a large amount of the D.A.R.E. expenses at the schools.
- Motion to approve Resolution No. R23-27 was voted upon with the following voice vote:
 - o Aye: Arnold, Bass, Cleaver, Knox, Mills, Skinner
 - o Nay:
 - Abstain:

-Resolution No. R23-27 Approved: 6-0-

Resolution No. R23-28 A Resolution by the Board of Aldermen of the City of Grain Valley Authorizing the City Administrator to Execute an Agreement with the Grain Valley School District for School Resource Services

- Alderman Bass moved to approve Resolution No. R23-28
- The Motion was Seconded by Alderman Skinner
 - Mr. Murphy explained this is an annual agreement with the school district that outlines the School Resource Officer (SRO) responsibilities and duties as well as the financial responsibilities of the city and school. The language of the agreement was approved by the school district board.
 - Alderman Skinner asked if the SRO's were able to carry their issued weapons into the school. Chief Turner confirmed the officers were able to carry their issued weapons in the school.
- Motion to approve Resolution No. R23-28 was voted upon with the following voice vote:
 - Aye: Arnold, Bass, Cleaver, Knox, Mills, Skinner
 - Nay:
 - Abstain:

| ELECTED OFFICIALS PRESENT | ELECTED OFFICIALS ABSENT | STAFF OFFICIALS PRESENT |
|---------------------------|--------------------------|--|
| Mayor Mike Todd | | City Administrator Ken Murphy |
| Alderman Dale Arnold | | Deputy City Administrator Theresa Osenbaugh |
| Alderman Shea Bass | | Chief Ed Turner |
| Alderman Tom Cleaver | | Finance Director Steven Craig |
| Alderman Rick Knox | | Parks and Recreation Director Shannon Davies |
| Alderman Darren Mills | | Community Development Director Mark Trosen |
| Alderman Ryan Skinner | | Deputy City Clerk Khalilah Holland |
| | | City Attorney Joe Lauber |



CITY OF GRAIN VALLEY

Board of Aldermen Meeting Minutes Regular Session

-Resolution No. R23-28 Approved: 6-0-

ITEM XV: Ordinances

Bill No. B23-06: An Ordinance Approving a Petition to Establish the Creekside Village Community Improvement District; Establishing the Term of Existence of the District; Directing the City Clerk to Report the Creation of the District to the Missouri Department of Economic Development; and Authorizing Certain Actions Related Thereto

Bill No. B23-06 was read by Deputy City Clerk Khalilah Holland for the second reading by title only

- Alderman Knox moved to accept the second reading of Bill No. **B23-06** and approve it as ordinance #2413
- The Motion was Seconded by Alderman Skinner
 - Mr. Murphy stated this is the second read of the ordinance to establish a Community Improvement District (CID) from a previous agenda to allow the applicant more time to schedule a meeting with those who would be impacted by the creation of the CID; however, only the Ward III Aldermen attended the meeting. There were no residents who attended the meeting the applicant scheduled.
 - Mayor Todd asked if the CID is not approved, and the alleys continue to deteriorate would the responsibility return to the city to condemn or fix the alleys and seek reimbursement. Mr. Murphy stated these are private alleys and the city has not had to address this type of situation but would be like a parking lot not meeting code requirements. Mr. Lauber further explained if the alleys were left to such disrepair it would be the owners issue and there would be a civil suit to recover damages. Mr. Lauber stated the city would be responsible for nuisance enforcement.
 - Alderman Skinner stated he doesn't like setting a precedent for other HOA's to establish a CID for a way to improve the community without the homeowner's approval. Alderman Skinner is concerned about the lack of oversight of the CID by not requiring any independent members to be on the CID and in this situation it's the HOA board members who would be the CID board members. Alderman Skinner is bothered by the lack of competitive procurement of services. Aldermen Skinner stated the alley condition should be handled by the HOA through private funds and the city should not be involved.
 - Alderman Cleaver infers by no residents showing up to the meeting the residents are neither for nor against the CID.
 - Bill Moore attorney with Rouse Frets White Goss Gentile Rhodes addressed the Board and stated notices were sent to the residents and stated the petition to

| ELECTED OFFICIALS PRESENT | ELECTED OFFICIALS ABSENT | STAFF OFFICIALS PRESENT |
|---------------------------|--------------------------|--|
| Mayor Mike Todd | | City Administrator Ken Murphy |
| Alderman Dale Arnold | | Deputy City Administrator Theresa Osenbaugh |
| Alderman Shea Bass | | Chief Ed Turner |
| Alderman Tom Cleaver | | Finance Director Steven Craig |
| Alderman Rick Knox | | Parks and Recreation Director Shannon Davies |
| Alderman Darren Mills | | Community Development Director Mark Trosen |
| Alderman Ryan Skinner | | Deputy City Clerk Khalilah Holland |
| | | City Attorney Joe Lauber |



establish the CID exceeded the state statue requirements.

- Mr. Trosen stated the city stopped receiving complaints on the conditions of the alleyways when it became clear the city was not responsible for maintenance.
- Mr. Moore state the purpose of creating the CID is to allow the HOA to borrow funds to pay for the repairs, a period of time to fix the alleys and establish a maintenance fund instead of a large amount of money being required upfront by the homeowners to cover the cost to repair.
- Mr. Moore stated the length of the CID would be related to the assessment required to repair, maintain the alley and pay the annual debt. The CID is there to be a funding mechanism not a governing body. The HOA board members are the governing body.
- Alderman Bass asked how much advanced notice was given to the residents. Mr.
 Moore stated the residents were given more than a weeks' notice.
- Alderman Bass requested clarification on the voting restrictions of the homeowners, how many units are in the HOA and how many units are owned by non-local investors. Mr. Moore explained the voting requirements, estimated the number of units to be 63 and the number of non-local owners to be more than 50 percent. Alderman Bass asked if a virtual meeting link was provided for the meeting. Mr. Moore said a virtual meeting link was not provided. Alderman Bass stated it concerned him and alarmed him that no owners showed up to the HOA meeting in support of the CID. Alderman Bass stated he generally agrees with Alderman Skinners concerns and does not think city government should be involved in private matters unless its an extenuating circumstance. Alderman Bass is concerned about the controls of the bidding process through the HOA.
- Alderman Arnold stated concern about the assessment added to the homeowners personal property taxes and if the homeowners aren't able to pay their personal property taxes after a number of the years their house may be foreclosed by nonpayment and as a HOA a lien on the property would not be satisfied until the property is sold and there may be a hardship for those who are limited income homeowners.
- Motion to accept the second reading of Bill No. B23-06 and approve it as ordinance #2413
 was voted upon with the following roll call vote:
 - Aye: Cleaver, Mills
 - Nay: Bass, Knox, Skinner, Arnold
 - Abstain:

-Bill No. B23-06 FAILED 2-4-0

Bill No. B23-08: An Ordinance of the Board of Aldermen of the City of Grain Valley, Missouri, Amending Chapter 650 of the Municipal Code to Add a New Section 650.020 Regarding the Rates of Gross Receipts Taxes for All Applicable Utilities Operating in the City

| ELECTED OFFICIALS PRESENT | ELECTED OFFICIALS ABSENT | STAFF OFFICIALS PRESENT |
|---------------------------|--------------------------|--|
| Mayor Mike Todd | | City Administrator Ken Murphy |
| Alderman Dale Arnold | | Deputy City Administrator Theresa Osenbaugh |
| Alderman Shea Bass | | Chief Ed Turner |
| Alderman Tom Cleaver | | Finance Director Steven Craig |
| Alderman Rick Knox | | Parks and Recreation Director Shannon Davies |
| Alderman Darren Mills | | Community Development Director Mark Trosen |
| Alderman Ryan Skinner | | Deputy City Clerk Khalilah Holland |
| | | City Attorney Joe Lauber |



Bill No. B23-08 was read by Deputy City Clerk Khalilah Holland for the first reading by title only

- Alderman Arnold moved to accept the first reading of Bill No. B23-08 and bring it back for a second reading by title only
- The Motion was Seconded by Alderman Skinner
 - Mr. Murphy explained Spire Energy received approval for a greater than 7 percent increase in their rates. Due to state statute, the city needs to pass an ordinance to maintain its current percentage of gross receipts from the utility company.
 - Mr. Lauber credits Mr. Craig for bringing it to his firm's attention, as the cities the firm represents had not seen the notice by Spire Energy. Mr. Lauber apologized for the Board needing to have a 1st and 2nd read on the same evening but there is a statutory 90-day deadline after the approval of the Public Service Commission that expires on March 19, 2023 for the city pass an ordinance to maintain its current percentage.
- Motion to accept the first reading of Bill No. **B23-08** and bring it back for a second reading was voted upon with the following voice vote:
 - Aye: Arnold, Bass, Cleaver, Knox, Mills, Skinner
 - o Nay:
 - o Abstain:

-Motion Approved 6-0-

Bill No. B23-08: An Ordinance of the Board of Aldermen of the City of Grain Valley, Missouri, Amending Chapter 650 of the Municipal Code to Add a New Section 650.020 Regarding the Rates of Gross Receipts Taxes for All Applicable Utilities Operating in the City

Bill No. B23-08 was read by Deputy City Clerk Khalilah Holland for the second reading by title only

- Alderman Arnold moved to accept the second reading of Bill No. B23-08 and approve it as ordinance #2414
- The Motion was Seconded by Alderman Skinner Cleaver
 - o None
- Motion to accept the first reading of Bill No. **B23-08** and approve it as ordinance #2414 was voted upon with the following roll call vote:
 - Aye: Bass, Bass, Cleaver, Knox, Mills, Skinner, Arnold
 - Nay:
 - Abstain:

-Bill No. B23-08 Became Ordinance #2414 6-0-

| ELECTED OFFICIALS PRESENT |
|---------------------------|
| Mayor Mike Todd |
| Alderman Dale Arnold |
| Alderman Shea Bass |
| Alderman Tom Cleaver |
| Alderman Rick Knox |
| Alderman Darren Mills |
| Alderman Ryan Skinner |

ELECTED OFFICIALS ABSENT



CITY OF GRAIN VALLEY Board of Aldermen Meeting Minutes

Regular Session

Bill No. B23-09: An Ordinance to Amend the Future Land Use Map in the 2014 Comprehensive Plan

Bill No. B23-09 was read by Deputy City Clerk Khalilah Holland for the first reading by title only

- Alderman Bass moved to accept the first reading of Bill No. **B23-09** and bring it back for a second reading by title only at the next regular meeting
- The Motion was Seconded by Alderman Knox
 - Mr. Murphy explained this is the change from single family to business park designation of future land use map.
- Motion to accept the first reading of Bill No. **B23-09** and bring it back for a second reading was voted upon with the following voice vote:
 - Aye: Arnold, Bass, Cleaver, Knox, Mills, Skinner
 - o Nay:
 - Abstain:

-Motion Approved 6-0-

Bill No. B23-10: An Ordinance Changing the Zoning on Approximately 4.83 Acres From District R-1 (Single Family Residential District) to R-1P (Single Family Residential District - Planned Overlay District) and change the Zoning on Approximately 11.44 Acres From District R-1 (Single Family Residential District) to District M-1P (Light Industrial - Planned Overlay District) and Approval of Preliminary Development Plan for Creekside Village 4th Plat

Bill No. B23-10 was read by Deputy City Clerk Khalilah Holland for the first reading by title only

- Alderman Cleaver moved to accept the first reading of Bill No. **B23-10** and bring it back for a second reading by title only at the next regular meeting
- The Motion was Seconded by Alderman Skinner
 - Mr. Murphy explained this is the zoning change.
 - Alderman Skinner asked who currently maintains Seymour north of Wolf Creek. Mr. Trosen stated the city owns it to the north property line of the track. The city owns Seymour Road because it was annexed when obtaining the ground to the east of Seymour Road. The city owns near Mcquerry Road to the northern portion of the property. Mr. Trosen confirmed maintenance of the road does not change.
- Motion to accept the first reading of Bill No. B23-10 and bring it back for a second reading
 was voted upon with the following voice vote:
 - Aye: Arnold, Bass, Cleaver, Knox, Mills, Skinner

ELECTED OFFICIALS ABSENT

- o Nay:
- o Abstain:

-Motion Approved 6-0-

ELECTED OFFICIALS PRESENT Mayor Mike Todd Alderman Dale Arnold Alderman Shea Bass Alderman Tom Cleaver Alderman Rick Knox Alderman Darren Mills Alderman Ryan Skinner



CITY OF GRAIN VALLEY

Board of Aldermen Meeting Minutes

Regular Session

ITEM XV: City Attorney Report

• Mr. Lauber reported his firm has a new associate joining the firm and an offer has been extended to another associate.

ITEM XVI: City Administrator & Staff Reports

- City Administrator Ken Murphy
 - o None
- Deputy City Administrator Theresa Osenbaugh
 - None
- Police Chief Ed Turner
 - o None
- Finance Director Steven Craig
 - o None
- Parks & Recreation Director Shannon Davies
 - o None
- Community Development Director Mark Trosen
 - Mr. Trosen presented an example of a public notice sign to be placed on property designated for public hearings to be posted 15 days prior to the public hearing.
- Deputy City Clerk Khalilah Holland
 - o None

ITEM XVIII: Board of Aldermen Reports & Comments

- Alderman Dale Arnold
 - Heartfelt condolence to the City of Hermann for the loss of officer and an injured officer
- Alderman Shea Bass
 None
- Alderman Tom Cleaver
 None
- Alderman Rick Knox
 - o None
 - Alderman Darren Mills
 - o none
- Alderman Ryan Skinner
 - o Extended condolences to the City of Hermann as well

ITEM XVIII: Mayor Report

None

ITEM XIX: Executive Session

None

ELECTED OFFICIALS ABSENT

ELECTED OFFICIALS PRESENT Mayor Mike Todd Alderman Dale Arnold Alderman Shea Bass Alderman Tom Cleaver Alderman Rick Knox Alderman Darren Mills Alderman Ryan Skinner



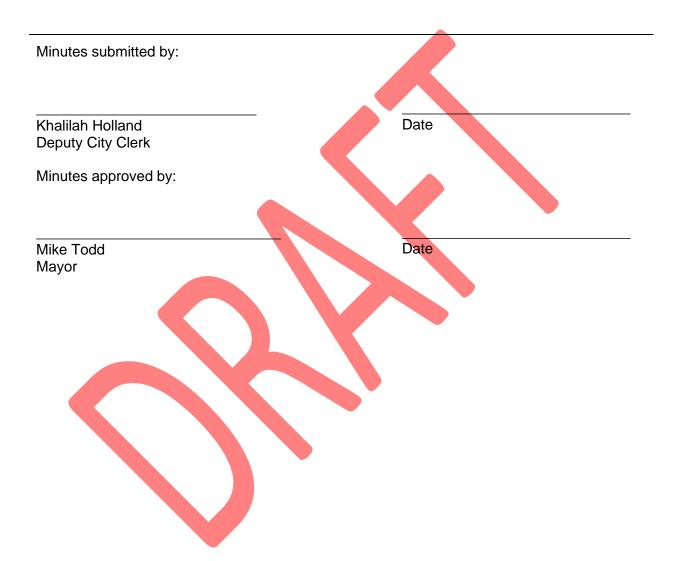
CITY OF GRAIN VALLEY

Board of Aldermen Meeting Minutes

Regular Session

ITEM XX: Adjournment

• The meeting adjourned at 8:57 P.M.



ELECTED OFFICIALS PRESENT Mayor Mike Todd Alderman Dale Arnold Alderman Shea Bass Alderman Tom Cleaver Alderman Rick Knox Alderman Darren Mills Alderman Ryan Skinner **ELECTED OFFICIALS ABSENT**

WIENTIONALLYIEFT BLANK

COUNCIL REPORT

PAGE: 1

| DEPARTMENT | FUND | VENDOR NAME | DESCRIPTION | AMOUNT_ |
|------------------|--------------|----------------------------|--|--------------------|
| NON-DEPARTMENTAL | GENERAL FUND | KCMO CITY TREASURER | KC EARNINGS TAX WH | 20.97 |
| | | MO DEPT OF REVENUE | MISSOURI WITHHOLDING | 2,721.17 |
| | | FRATERNAL ORDER OF POLICE | EMPLOYEE DEDUCTIONS | 378.00 |
| | | HAMPEL OIL INC | CJC FUEL | 633.91 |
| | | AFLAC | AFLAC AFTER TAX | 73.73 |
| | | | AFLAC CRITICAL CARE | 14.86 |
| | | | AFLAC PRETAX | 226.33 |
| | | | AFLAC-W2 DD PRETAX | 227.72 |
| | | MIDWEST PUBLIC RISK | DENTAL | 158.12 |
| | | | OPEN ACCESS | 414.75 |
| | | | OPEN ACCESS | 249.55 |
| | | | OPEN ACCESS | 323.28 |
| | | | HSA | 229.63 |
| | | | HSA | 1,826.62 |
| | | | HSA | 22.63 |
| | | | VISION | 24.00 |
| | | | VISION | 52.16 |
| | | | VISION | 121.15 |
| | | | VISION | 18.59 |
| | | HSA BANK | HSA - GRAIN VALLEY, MO | 270.78 |
| | | | HSA - GRAIN VALLEY, MO | 601.06 |
| | | | TURNER | 75.00- |
| | | CITY OF GRAIN VALLEY -FLEX | FLEX - DEPENDENT CARE | 294.18 |
| | | | FLEX PLAN | 70.00 |
| | | MISSIONSQUARE RETIREMENT | MISSIONSQUARE 457 % | 933.55 |
| | | | MISSIONSQUARE 457 | 425.62 |
| | | | MISSIONSQUARE ROTH IRA | 67.45 |
| | | INTERNAL REVENUE SERVICE | FEDERAL WH | 7,690.23 |
| | | | SOCIAL SECURITY | 5,371.20 |
| | | | MEDICARE | 1,256.17 |
| | | | TOTAL: | 24,642.41 |
| HR/CITY CLERK | GENERAL FUND | MISSOURI LAGERS | MONTHLY CONTRIBUTIONS | 385.52 |
| | | GENERAL CODE LLC | CODE SUPPLEMENT 2/28/23 | 971.12 |
| | | AUTHORIZE.NET | FEB 2023 TRANSACTIONS | 25.00 |
| | | | FEB 2023 TRANSACTIONS | 29.80 |
| | | | FEB 2023 TRANSACTIONS | |
| | | INTERNATIONAL CODE COUNCIL | 2018 PERMIT TECH SERIES: S | 69.00 |
| | | MIDWEST PUBLIC RISK | DENTAL | 51.84 |
| | | | OPEN ACCESS | 365.96 |
| | | | HSA | 259.33 |
| | | | HSA | 358.21 |
| | | HSA BANK | HSA - GRAIN VALLEY, MO | 100.27 |
| | | MERCHANT SERVICES | MARCH 2023 MONTHLY FEES | 40.28 |
| | | JAMIE LOGAN | MEALS: MOCCFOA SPRING CONF | 170.50 |
| | | INTERNAL REVENUE SERVICE | SOCIAL SECURITY | 177.80 |
| | | | MEDICARE | 41.58 |
| | | PSHRA | HOLLAND MEMBERSHIP | |
| | | | HOLLAND: 2023 CONFERENCE R | |
| | | | TOTAL: | _ |
| | GENERAL FUND | NETSTANDARD INC | SERVER ROOM MOVE/ARUBA WIR | 1,233.75 |
| INFORMATION TECH | | | | |
| INFORMATION TECH | | | BUILD WORKSTATION FOR TURN | 165.00 |
| INFORMATION TECH | | | BUILD WORKSTATION FOR TURN Data Back-up | 165.00 1,100.00 |
| INFORMATION TECH | | | | |

COUNCIL REPORT

PAGE: 2

| DEPARTMENT | FUND | VENDOR NAME | DESCRIPTION | AMOUNT |
|----------------|--------------|--|--|----------------------------|
| | | COBAN TECHNOLOGIES INC | COBAN DVMS SOLUTION RENEWA | 1,485.00 |
| | | AMAZON.COM | EXTERNAL CD DVD DRIVE | 79.18 |
| | | | PORTABLE DVD WRITER DRIVE | 107.96 |
| | | | FLASH DRIVES/SELF ADHESIVE | 24.79 |
| | | | TOTAL: | 8,725.78 |
| BLDG & GRDS | GENERAL FUND | A&A ELECTRICAL INC | CAT6 Runs | 940.00 |
| | | AAA DISPOSAL SERVICE INC | 50% FACILITIES MAINTENANCE | 90.00 |
| | | COMCAST - HIERARCY ACCT | CITY HALL | 53.33 |
| | | | CITY HALL | 210.60 |
| | | ORKIN | MARCH 2023 MAIN ST SERVICE | 81.89 |
| | | SC REALTY SERVICES | MAR 2023 JANITORIAL SERVIC | 1,062.27 |
| | | MO DIVISION OF FIRE SAFETY | ELEVATOR CERTIFICATE RENEW | 15.45 |
| | | KENNYCO INDUSTRIES | 2) 7.0 AH 12V BATTERY | 38.64 |
| | | SPIRE | 33333 - 624 JAMES ROLLO CT | 71.07 |
| | | | 41111 - 711 S MAIN ST 70% | 135.37 |
| | | COMCAST | FEB 2023 FIBER | 445.70 |
| | | | MAR 2023 FIBER | 445.70 |
| | | | TOTAL: | 3,590.02 |
| ADMINISTRATION | GENERAL FUND | MISSOURI MUNICIPAL LEAGUE | OSENBAUGH: 2023 MCMA SPRIN | 200.00 |
| | | | MURPHY: 2023 MCMA SPRING C | 200.00 |
| | | MISSOURI LAGERS | MONTHLY CONTRIBUTIONS | 587.76 |
| | | AMAZON.COM | WALL MOUNTS | 65.44 |
| | | PARTY CITY | TISSUE PAPER | 6.56 |
| | | PURCHASE POWER | POSTAGE | 2,020.99 |
| | | MIDWEST PUBLIC RISK | DENTAL | 2,020.99 |
| | | MIDWEST TOBLIC KISK | DENTAL | 1.98 |
| | | | OPEN ACCESS | 26.19 |
| | | | HSA | 11.64 |
| | | | HSA | 427.82 |
| | | HSA BANK | HSA - GRAIN VALLEY, MO | 99.96 |
| | | NSA DANK | HSA - GRAIN VALLEI, MO | 2.20 |
| | | υλωρηών αν υτιπών | LODGING: MML LEGISLATIVE D | 168.00 |
| | | HAMPTON BY HILTON | LODGING: MML LEGISLATIVE D | |
| | | DIMNEY DOMES CLODAL PINAMOTAL SPRITCES | | |
| | | PITNEY BOWES GLOBAL FINANCIAL SERVICES LAUBER MUNICIPAL LAW LLC | QTRLY PYMNT 12/08/22-03/07 FEB 2023 SPECIAL COUNSEL E | 140.76 70.50 |
| | | | SOCIAL SECURITY | |
| | | INTERNAL REVENUE SERVICE | MEDICARE | 304.14 71.14 |
| | | CDEAMAMEDICA EINANCIAI CEDUICEC CODD | | 118.50 |
| | | GREATAMERICA FINANCIAL SERVICES CORP. | | 118.50 |
| | | | TOTAL: | 4,834.07 |
| | | | 011120 | 24.00 |
| SLECTED | GENERAL FUND | PAPA MURPHYS | SALADS | 24.08 |
| | | JACKSON COUNTY ELECTION BOARD | 04/04/23 JCEB ELECTION DEP | |
| | | GRAIN VALLEY PARTNERSHIP | MILLS MAR LUNCHEON | 20.00 |
| | | BAKING WITH A BASS LLC | CUPCAKES FOR PD GROUNDBREA | 88.00 |
| | | CUSTOM SIGNS | NAME PLATES | 37.71 |
| | | CASEYS GENERAL STORE #3325 | FOOD FOR STAFF LUNCH | <u>128.70</u> 17,293.49 |
| | | | | · |
| LEGAL | GENERAL FUND | LAUBER MUNICIPAL LAW LLC | FEB 2023 CITY ATTORNEY | 10,097.60 |
| | | | TOTAL: | 10,097.60 |
| FINANCE | GENERAL FUND | MO DEPT OF REVENUE | MISSOURI WITHHOLDING | 0.50 |
| | | MISSOURI LAGERS | MONTHLY CONTRIBUTIONS | 374.56 |

COUNCIL REPORT

PAGE: 3

DEPARTMENT FUND VENDOR NAME DESCRIPTION AMOUNT MIDWEST PUBLIC RISK DENTAL 34.90 265.15 HSA HSA 348.67 HSA BANK HSA - GRAIN VALLEY, MO 100.00 INTERNAL REVENUE SERVICE SOCIAL SECURITY 171.58 MEDICARE 40.14 TOTAL: 1,335.50 210.00 COURT GENERAL FUND CITY OF BLUE SPRINGS PRISONER HOUSING - FEB 202 MISSOURI LAGERS MONTHLY CONTRIBUTIONS 204.67 MIDWEST PUBLIC RISK DENTAL 18.00 DENTAL 0.93 OPEN ACCESS 398.00 14.09 HSA HSA BANK HSA - GRAIN VALLEY, MO 2.66 MERCHANT SERVICES MARCH 2023 MONTHLY FEES 29.71 ROSS MILLER CLEANERS DRY CLEANING: BLANKETS 23.45 LAUBER MUNICIPAL LAW LLC FEB 2023 CITY PROSECUTOR 11,862.00 INTERNAL REVENUE SERVICE SOCIAL SECURITY 159.42 MEDICARE 37.28 TOTAL: 12,960.21 VICTIM SERVICES GENERAL FUND MIDWEST PUBLIC RISK DENTAL 18.00 321.00 HSA HSA BANK HSA - GRAIN VALLEY, MO 75.00 INTERNAL REVENUE SERVICE SOCIAL SECURITY 100.05 MEDICARE 23.40 TOTAL: 537.45 FLEET GENERAL FUND CLARKS TOOL & EQUIPMENT DIGITAL INFLATOR GAUGE W/ 114.30 MISSOURI LAGERS MONTHLY CONTRIBUTIONS 127.71 17" XTRACLEAR/22" XTRACLEA ADVANCE AUTO PARTS 28.12 OREILLY AUTOMOTIVE INC OIL FILTER 17.58 MINI BULB 3.73 KORNIS ELECTRIC SUPPLY INC 3M PREMIUM VINYL TAPE 25.75 S/S FW/BLACK FLEXHST/BLACK FASTENAL COMPANY 125.88 MIDWEST PUBLIC RISK DENTAL 17.94 165.02 HSA HSA BANK HSA - GRAIN VALLEY, MO 38.55 CINTAS CORPORATION # 430 PW/WOLTZ UNIFORMS 4.70 INTERNAL REVENUE SERVICE SOCIAL SECURITY 65.44 MEDICARE 15.31 22,568.09 VEHICLE SERVICE GROUP LLC ROTARY FLEX MAX 414 LIFT ____ TOTAL 23,318.12 POLICE GENERAL FUND MISSOURI LAGERS EMPLOYER CONTRIBUTIONS 7,714.61 MONTHLY CONTRIBUTIONS 429.29 ADVANCE AUTO PARTS BATTERY-GOLD/BATTERY FEE 295.78 RELAYS 30.32 CABIN AIR FILTER 15.99 AMAZON.COM EXPANDING FILE FOLDERS 70.96 RECOGNITION PLUS NAME PLATES/PLAQUES 176.00 OREILLY AUTOMOTIVE INC WIPER BLADE 19.98 KC WIRELESS INC SMA CONNECTOR/REV POL SMA 109.56 HAMPEL OIL INC FUEL 1,688.79 FUEL 229.48

COUNCIL REPORT

PAGE: 4

| DEPARTMENT | FUND | VENDOR NAME | DESCRIPTION | AMOUNT |
|--------------------|------------------|--|-----------------------------|--------------------|
| | | GULF STATES DISTRIBUTORS | CASE | 415.00 |
| | | LEXISNEXIS RISK DATA MGMT INC | FEB 2023 MIN COMM/SEARCHES | 200.00 |
| | | GOODYEAR COMMERCIAL TIRE | 3) GY 245/55R18 EAG RSA VS | |
| | | INTERNATIONAL LAW ENFORCEMENT EDUCATOR | | |
| | | JEFF PALECEK | MEALS: 2023 ILEETA CONFERE | 332.00 |
| | | MIDWEST PUBLIC RISK | DENTAL | 198.00 |
| | | MIDWESI POBLIC KISK | DENTAL | 488.60 |
| | | | | |
| | | | OPEN ACCESS OPEN ACCESS | 1,964.25 796.00 |
| | | | OPEN ACCESS | 861.45 |
| | | | OPEN ACCESS | 758.10 |
| | | | | 530.30 |
| | | | HSA HSA | 2,889.00 |
| | | | | |
| | | 103 D30W | HSA | 5,578.80 |
| | | HSA BANK | HSA - GRAIN VALLEY, MO | 450.00 |
| | | | HSA - GRAIN VALLEY, MO | 900.00 |
| | | | TURNER | 100.00 |
| | | ACEK9 | AXEL/DOZER: 1 YEAR SERVICE | |
| | | OAK GROVE ANIMAL CLINIC | VET CARE FOR AXEL | 76.20 |
| | | ROYAL SIGNS & GRAPHICS INC | VEHICLE GRAPHICS | 140.00 |
| | | INTERNAL REVENUE SERVICE | SOCIAL SECURITY | 3,812.16 |
| | | | MEDICARE | 891.56 |
| | | JACKSON COUNTY MGR OF FINANCE | DISPATCH SERVICES | 8,157.20 |
| | | REJIS COMMISSION | REJIS FOR SRO'S | 460.00 |
| | | | SUPPORT | 65.00 |
| | | CLUB CAR WASH OPERATING, LLC | CAR WASHES | 190.00 |
| | | GREATAMERICA FINANCIAL SERVICES CORP. | MAR 2023 GFI LEASE | 237.00 |
| | | | MAR 2023 GFI LEASE | 237.00 |
| | | | MAR 2023 GFI LEASE | 120.00 |
| | | LEADSONLINE PARENT LLC | INVESTIGATION SERVICE PACK | 2,819.00 |
| | | TONYBLAUER - BLAUER TACTICAL | THOMPSON: SPEAR SYSTEM TRA | 750.00 |
| | | | TOTAL: | 46,121.50 |
| NIMAL CONTROL | GENERAL FUND | MISSOURI LAGERS | MONTHLY CONTRIBUTIONS | 168.99 |
| | | HAMPEL OIL INC | FUEL | 51.40 |
| | | MIDWEST PUBLIC RISK | OPEN ACCESS | 398.00 |
| | | INTERNAL REVENUE SERVICE | SOCIAL SECURITY | 87.31 |
| | | | MEDICARE | 20.42 |
| | | | TOTAL: | 726.12 |
| LANNING & ENGINEER | ING GENERAL FUND | MISSOURI LAGERS | MONTHLY CONTRIBUTIONS | 901.21 |
| | | OREILLY AUTOMOTIVE INC | WIPER BLADE/OIL FILTER | 27.93 |
| | | HAMPEL OIL INC | FUEL | 27.55 |
| | | | | 125.00 |
| | | MRC I, LLC | PICKUP FEE | 49.43 |
| | | MIDWEST PUBLIC RISK | DENTAL | |
| | | | DENTAL | 10.24 |
| | | | OPEN ACCESS | 113.72 |
| | | | HSA | 881.51 |
| | | | HSA | 88.02 |
| | | HSA BANK | HSA - GRAIN VALLEY, MO | 205.96 |
| | | | HSA - GRAIN VALLEY, MO | 14.33 |
| | | MERCHANT SERVICES | MARCH 2023 MONTHLY FEES | 29.67 |
| | | JACKSON COUNTY RECORDER | ORDINANCE | 27.74 |
| | | | | 100 01 |
| | | INTERNAL REVENUE SERVICE | SOCIAL SECURITY | 493.34 |
| | | INTERNAL REVENUE SERVICE | SOCIAL SECURITY MEDICARE | 493.34 115.38 |

COUNCIL REPORT

PAGE: 5

| DEPARTMENT | FUND | VENDOR NAME | DESCRIPTION | AMOUNT |
|------------------|-----------|------------------------------------|-----------------------------|---------------------------|
| | | | NOTICE: BZA HEARING VARIAN | 39.60 |
| | | | NOTICE: RFP FOR ELECTRICAL | 19.80 |
| | | | NOTICE: RFP BUILDING MAINT | 19.80 |
| | | | NOTICE: RFP HVAC PREVENTAT | 19.80 |
| | | TIMOTHY J LYNCH | PUBLIC HEARING YARD SIGNS | |
| | | | TOTAL: | 3,744.89 |
| | | | | |
| NON-DEPARTMENTAL | PARK FUND | KCMO CITY TREASURER | KC EARNINGS TAX WH | 23.98 |
| | | MO DEPT OF REVENUE | MISSOURI WITHHOLDING | 528.20 |
| | | FAMILY SUPPORT PAYMENT CENTER | SMITH CASE 91316387 | 92.31 |
| | | AFLAC | AFLAC CRITICAL CARE | 6.78 |
| | | | AFLAC PRETAX | 54.46 |
| | | | AFLAC-W2 DD PRETAX | 57.20 |
| | | MIDWEST PUBLIC RISK | DENTAL | 13.54 |
| | | | OPEN ACCESS | 18.72 |
| | | | HSA | 134.65 |
| | | | HSA | 39.70 |
| | | | VISION | 8.00 |
| | | | VISION | 17.17 |
| | | | VISION | 2.15 |
| | | | VISION | 0.77 |
| | | HSA BANK | HSA - GRAIN VALLEY, MO | 186.23 |
| | | | HSA - GRAIN VALLEY, MO | 113.84 |
| | | CITY OF GRAIN VALLEY -FLEX | FLEX - DEPENDENT CARE | 55.73 |
| | | MISSIONSQUARE RETIREMENT | MISSIONSQUARE 457 % | 343.14 |
| | | | MISSIONSQUARE 457 | 226.04 |
| | | | MISSIONSQUARE ROTH IRA | 158.87 |
| | | | MISSIONSQUARE ROTH IRA | 47.56 |
| | | INTERNAL REVENUE SERVICE | FEDERAL WH | 1,412.05 |
| | | | SOCIAL SECURITY MEDICARE | 1,042.10 |
| | | | MEDICARE | <u>243.70</u> 4,826.89 |
| | | | | |
| PARK ADMIN | PARK FUND | NETSTANDARD INC | Clarity Services | 587.10 |
| | | MISSOURI LAGERS | MONTHLY CONTRIBUTIONS | 718.91 |
| | | AT&T | U-VERSE PARK MAINTENANCE | 64.20 |
| | | COMCAST - HIERARCY ACCT | CITY HALL | 8.03 |
| | | | CITY HALL | 41.69 |
| | | NATIONAL REC AND PARK ASSOCIATION | DAVIES: MEMBERSHIP | 180.00 |
| | | HAMPEL OIL INC | FUEL | 140.20 |
| | | MIDWEST PUBLIC RISK | DENTAL | 3.50 |
| | | | DENTAL | 51.90 |
| | | | OPEN ACCESS | 73.19 |
| | | | HSA | 633.61 |
| | | | HSA | 62.39 |
| | | | HSA | 136.60 |
| | | HSA BANK | HSA - GRAIN VALLEY, MO | 14.58 |
| | | | HSA - GRAIN VALLEY, MO | 139.07 |
| | | METALSBETTER ROOFING & SHEET METAL | REMOVE & DISPOSE EXISTING | 8,000.00 |
| | | MOBILE TEXT ALERTS | KEYWORD "PROGRAMS" FOR 11 | 55.00 |
| | | COMCAST | FEB 2023 FIBER | 74.28 |
| | | | MAR 2023 FIBER | 74.28 |
| | | INTERNAL REVENUE SERVICE | SOCIAL SECURITY | 442.06 |
| | | | MEDICARE | 103.38 |
| | | | | |
| | | MARGARITAVILLE LAKE RESORT | DAVIES: MPRA CONF LODGING | 351.81 |

COUNCIL REPORT

| DEPARTMENT | FUND | VENDOR NAME | DESCRIPTION | AMOUNT_ |
|------------------|-----------|--|---|---|
| | | | ROOT: MPRA CONF LODGING | 351.81 |
| | | WOBBLY BOOTS ROADHOUSE | DINNER FOR 3 AT MPRA CONFE | 68.73 |
| | | JB'S BOATHOUSE | LUNCH FOR 2 AT MPRA CONFER | 47.36 |
| | | | TOTAL: | 12,775.49 |
| PARKS STAFF | PARK FUND | CLARKS TOOL & EQUIPMENT | DIGITAL PISTOL GRIP INFLAT | 32.90 |
| | | MISSOURI LAGERS | MONTHLY CONTRIBUTIONS | 646.49 |
| | | ADVANCE AUTO PARTS | AIR 1/ROT T5/ROT T5 | 160.73 |
| | | OREILLY AUTOMOTIVE INC | HYD FILTER/AIR FILTER | 147.96 |
| | | | 5GALTRACTRFL | 279.96 |
| | | WEST CENTRAL ELECTRIC COOP INC | 01/27-02/27 BALLPARK COMPL | 161.37 |
| | | HOME DEPOT CREDIT SERVICES | GRADE STAKES | 71.62 |
| | | MENARDS - INDEPENDENCE | REINFORCING MESH | 288.76 |
| | | MIDWEST PUBLIC RISK | DENTAL | 54.00 |
| | | | HSA | 963.00 |
| | | HSA BANK | HSA - GRAIN VALLEY, MO | 225.00 |
| | | MO DIVISION OF FIRE SAFETY | ELEVATOR CERTIFICATE RENEW | 2.57 |
| | | KENNYCO INDUSTRIES | 2) 7.0 AH 12V BATTERY | 6.44 |
| | | SPIRE | 00609 - 600 BUCKNER TARSNE | 193.46 |
| | | | 33333 - 624 JAMES ROLLO CT | 35.55 |
| | | OAK GROVE RENTAL INC | STUMP GRINDER/PROTECTIVE H | 275.00 |
| | | LAWN & LEISURE | FUEL FILTER/3LB .095 QUIET | 233.62 |
| | | INTERNAL REVENUE SERVICE | SOCIAL SECURITY | 323.96 |
| | | | MEDICARE | 75.76 |
| | | | TOTAL: | 4,178.15 |
| RECREATION | PARK FUND | AMAZON.COM | CORRUGATED PLASTIC CARDBOA | 28.00 |
| | | | STORYBOOK TRAIL BOOKS | 32.94 |
| | | | TOTAL: | 60.94 |
| COMMUNITY CENTER | PARK FUND | AAA DISPOSAL SERVICE INC | COMMUNITY CENTER | 65.00 |
| | | UNIFIRST CORPORATION | JANITORIAL SUPPLIES | 158.88 |
| | | MISSOURI LAGERS | MONTHLY CONTRIBUTIONS | 421.45 |
| | | COMCAST - HIERARCY ACCT | COMMUNITY CENTER | 273.36 |
| | | AMAZON.COM | VINYL GLOVES | 17.96 |
| | | | TRASH CAN LINERS | 47.90 |
| | | | LAPTOP CHARGER/PICKLEBALLS | 127.99 |
| | | | LAPTOP CHARGER/PICKLEBALLS | 18.99 |
| | | | LAPTOP CHARGER/PICKLEBALLS | 51.21 |
| | | | MULTIFOLD TOWELS | 142.32 |
| | | | HDMI TO DVI ADAPTER | 7.83 |
| | | | | |
| | | | SIGN/BROCHURE HOLDERS | 47.94 |
| | | | SIGN/BROCHURE HOLDERS GLADE PLUGINS/SPRAY BOTTLE | 47.94 62.95 |
| | | AUTHORIZE.NET | | |
| | | AUTHORIZE.NET KORNIS ELECTRIC SUPPLY INC | GLADE PLUGINS/SPRAY BOTTLE | 62.95 |
| | | | GLADE PLUGINS/SPRAY BOTTLE FEB 2023 TRANSACTIONS | 62.95 67.70 |
| | | KORNIS ELECTRIC SUPPLY INC | GLADE PLUGINS/SPRAY BOTTLE FEB 2023 TRANSACTIONS DOUBLE END WIRING 15W T8 L | 62.95 67.70 79.50 |
| | | KORNIS ELECTRIC SUPPLY INC | GLADE PLUGINS/SPRAY BOTTLE FEB 2023 TRANSACTIONS DOUBLE END WIRING 15W T8 L DENTAL | 62.95 67.70 79.50 36.00 |
| | | KORNIS ELECTRIC SUPPLY INC MIDWEST PUBLIC RISK | GLADE PLUGINS/SPRAY BOTTLE FEB 2023 TRANSACTIONS DOUBLE END WIRING 15W T8 L DENTAL HSA | 62.95 67.70 79.50 36.00 642.00 150.00 |
| | | KORNIS ELECTRIC SUPPLY INC MIDWEST PUBLIC RISK HSA BANK | GLADE PLUGINS/SPRAY BOTTLE FEB 2023 TRANSACTIONS DOUBLE END WIRING 15W T8 L DENTAL HSA HSA - GRAIN VALLEY, MO | 62.95 67.70 79.50 36.00 642.00 150.00 177.05 |
| | | KORNIS ELECTRIC SUPPLY INC MIDWEST PUBLIC RISK HSA BANK SC REALTY SERVICES | GLADE PLUGINS/SPRAY BOTTLE FEB 2023 TRANSACTIONS DOUBLE END WIRING 15W T8 L DENTAL HSA HSA - GRAIN VALLEY, MO MAR 2023 JANITORIAL SERVIC | 62.95 67.70 79.50 36.00 642.00 150.00 177.05 |
| | | KORNIS ELECTRIC SUPPLY INC MIDWEST PUBLIC RISK HSA BANK SC REALTY SERVICES ROYAL ROOTER & PLUMBING LLC | GLADE PLUGINS/SPRAY BOTTLE FEB 2023 TRANSACTIONS DOUBLE END WIRING 15W T8 L DENTAL HSA HSA - GRAIN VALLEY, MO MAR 2023 JANITORIAL SERVIC WOMEN'S MIDDLE SHOWER REPA | 62.95 67.70 79.50 36.00 642.00 150.00 177.05 430.00 |
| | | KORNIS ELECTRIC SUPPLY INC MIDWEST PUBLIC RISK HSA BANK SC REALTY SERVICES ROYAL ROOTER & PLUMBING LLC | GLADE PLUGINS/SPRAY BOTTLE FEB 2023 TRANSACTIONS DOUBLE END WIRING 15W T8 L DENTAL HSA HSA - GRAIN VALLEY, MO MAR 2023 JANITORIAL SERVIC WOMEN'S MIDDLE SHOWER REPA 21111 - 713 S MAIN ST | 62.95 67.70 79.50 36.00 642.00 150.00 177.05 430.00 496.12 |
| | | KORNIS ELECTRIC SUPPLY INC MIDWEST PUBLIC RISK HSA BANK SC REALTY SERVICES ROYAL ROOTER & PLUMBING LLC SPIRE | GLADE PLUGINS/SPRAY BOTTLE FEB 2023 TRANSACTIONS DOUBLE END WIRING 15W T8 L DENTAL HSA HSA - GRAIN VALLEY, MO MAR 2023 JANITORIAL SERVIC WOMEN'S MIDDLE SHOWER REPA 21111 - 713 S MAIN ST 22222 - 713 S MAIN ST A | 62.95 67.70 79.50 36.00 642.00 150.00 177.05 430.00 496.12 46.00 |
| | | KORNIS ELECTRIC SUPPLY INC MIDWEST PUBLIC RISK HSA BANK SC REALTY SERVICES ROYAL ROOTER & PLUMBING LLC SPIRE MERCHANT SERVICES | GLADE PLUGINS/SPRAY BOTTLE FEB 2023 TRANSACTIONS DOUBLE END WIRING 15W T8 L DENTAL HSA HSA - GRAIN VALLEY, MO MAR 2023 JANITORIAL SERVIC WOMEN'S MIDDLE SHOWER REPA 21111 - 713 S MAIN ST 22222 - 713 S MAIN ST A MARCH 2023 MONTHLY FEES | 62.95 67.70 79.50 36.00 642.00 150.00 177.05 430.00 496.12 46.00 806.44 |

COUNCIL REPORT

PAGE: 7

| DEPARTMENT | FUND | VENDOR NAME | DESCRIPTION | AMOUNT |
|------------------|----------------|---------------------------------------|----------------------------|----------|
| | | INTERNAL REVENUE SERVICE | SOCIAL SECURITY | 276.08 |
| | | | MEDICARE | 64.56 |
| | | JULIE HENGEL | 02/20-02/27 SILVERSNEAKERS | 50.00 |
| | | GREATAMERICA FINANCIAL SERVICES CORP. | MAR 2023 GFI LEASE | 237.00 |
| | | GREATAMENTCA FINANCIAL SERVICES CONT. | MAR 2023 GFI LEASE | 119.00 |
| | | ADADOOT MANUFACTURING OO ING | | |
| | | ABAROOT MANUFACTURING CO INC | CORNER MEDALLIONS | 158.40 |
| | | TIVITY HEALTH - SILVERSNEAKERS | KEY: CIRCUIT CLASS CERTIFI | |
| | | | TOTAL: | 5,927.56 |
| POOL | PARK FUND | FASTENAL COMPANY | 3/8-16X5 BHSCS SS/3/8" MED | 81.45 |
| | | | 3/8-16X5 BHSCS SS | 18.23 |
| | | HOME DEPOT CREDIT SERVICES | PAINT/SPRAYER/DECK SCRUB/K | 300.54 |
| | | | RATCHET TIE DOWN/PAINT/UTI | 115.84 |
| | | THE STEEL SOURCE | LIFEGUARD STAND REPAIR | 30.00 |
| | | THE STEEL SOURCE | TOTAL: | 546.06 |
| | | | | |
| ION-DEPARTMENTAL | TRANSPORTATION | MO DEPT OF REVENUE | MISSOURI WITHHOLDING | 170.08 |
| | | FAMILY SUPPORT PAYMENT CENTER | DZEKUNSKAS CASE 41452523 | 30.00 |
| | | AFLAC | AFLAC PRETAX | 4.64 |
| | | | AFLAC-W2 DD PRETAX | 8.05 |
| | | MIDWEST PUBLIC RISK | DENTAL | 15.41 |
| | | | OPEN ACCESS | 27.65 |
| | | | OPEN ACCESS | 67.87 |
| | | | HSA | 45.08 |
| | | | HSA | 121.59 |
| | | | | |
| | | | HSA | 22.62 |
| | | | VISION | 1.60 |
| | | | VISION | 1.37 |
| | | | VISION | 4.40 |
| | | | VISION | 3.95 |
| | | HSA BANK | HSA - GRAIN VALLEY, MO | 8.21 |
| | | | HSA - GRAIN VALLEY, MO | 62.11 |
| | | MISSIONSQUARE RETIREMENT | MISSIONSQUARE 457 % | 73.30 |
| | | | MISSIONSQUARE 457 | 60.00 |
| | | | MISSIONSQUARE ROTH IRA | 50.00 |
| | | INTERNAL REVENUE SERVICE | FEDERAL WH | 508.49 |
| | | | SOCIAL SECURITY | 311.90 |
| | | | MEDICARE | 72.94 |
| | | | TOTAL: | 1,671.26 |
| | | | | |
| TRANSPORTATION | TRANSPORTATION | NETSTANDARD INC | Data Back-up | 220.00 |
| | | | Clarity Services | 352.26 |
| | | | Office 365 | 201.50 |
| | | CARTER WATERS | K SATUROCK PREMIUM W/ KEVL | 241.50 |
| | | MISSOURI LAGERS | MONTHLY CONTRIBUTIONS | 615.69 |
| | | MISSOURI VOCATIONAL ENTERPRISES | FLAT PLATE | 5.25 |
| | | ADVANCE AUTO PARTS | OIL FILTER/ROTT4TR/AIR FIL | 22.46 |
| | | CTEC HOLDING CO LLC | WIPER TRANS | 86.69 |
| | | COMCAST - HIERARCY ACCT | CITY HALL | 1.00 |
| | | | | |
| | | | CITY HALL | 15.45 |
| | | | PW 36084 | 24.37 |
| | | | TYER RD | 24.97 |
| | | | PW 59845 | 37.37 |
| | | | PW 59845 | 61.67 |
| | | AMAZON.COM | FLASH DRIVES/SELF ADHESIVE | 2.71 |
| | | | | |

COUNCIL REPORT

PAGE: 8

| EPARTMENT | FUND | VENDOR NAME | DESCRIPTION | AMOUNT |
|------------------|--------------------|---------------------------------------|--|-----------------|
| | | | 10PK TOWELS | 14.99 |
| | | ORKIN | MARCH 2023 MAIN ST SERVICE | 7.02 |
| | | OMIN | MARCH 2023 JAMES ROLLO SER | 17.19 |
| | | THE UPS STORE | SHIPPING FEES | 24.57 |
| | | HAMPEL OIL INC | FUEL | 147.58 |
| | | STREETWISE INC | PCMS 1500 VER-MAC FULL MAT | 3,869.00 |
| | | SOUTHWEST AIRLINES | MARTIN: APWA CONF FLIGHTS | 90.78 |
| | | | TROSEN: APWA CONF FLIGHTS | 90.96 |
| | | MIDWEST PUBLIC RISK | DENTAL | 10.65 |
| | | MIDWEDT TODETC KTOK | DENTAL | 59.11 |
| | | | OPEN ACCESS | 130.95 |
| | | | OPEN ACCESS | 265.34 |
| | | | HSA | 203.34 |
| | | | HSA | 189.97 |
| | | | HSA | 418.41 |
| | | | | 88.02 |
| | | IICA DANK | HSA | |
| | | HSA BANK | HSA - GRAIN VALLEY, MO | 44.40 |
| | | | HSA - GRAIN VALLEY, MO | 114.34 |
| | | SC REALTY SERVICES | MAR 2023 JANITORIAL SERVIC | 106.23 |
| | | MO DIVISION OF FIRE SAFETY | ELEVATOR CERTIFICATE RENEW | 1.55 |
| | | KENNYCO INDUSTRIES | 2) 7.0 AH 12V BATTERY | 3.86 |
| | | SPIRE | 31111 - 405 JAMES ROLLO 20 | 129.49 |
| | | | 33333 - 624 JAMES ROLLO CT | 71.07 |
| | | | 41111 - 711 S MAIN ST 6% 81111 - 618 JAMES ROLLO CT | 11.60 111.70 |
| | | CINTAS CORPORATION # 430 | PW/WOLTZ UNIFORMS | 21.42 |
| | | EJ EQUIPMENT INC | EQUIPMENT MAINTENANCE | 61.25 |
| | | COMCAST | FEB 2023 FIBER | 44.57 |
| | | | MAR 2023 FIBER | 44.57 |
| | | OAK GROVE RENTAL INC | DINGO/BUCKET/TRAILER/LOG C | 50.20 |
| | | QUIKTRIP #00259 | SMALL EQUIP FUEL | 3.63 |
| | | INTERNAL REVENUE SERVICE | SOCIAL SECURITY | 311.90 |
| | | | MEDICARE | 72.96 |
| | | AMERICAN MESSAGING SERVICES, LLC | SERVICE FROM 3/1/23-2/29/2 | |
| | | GREATAMERICA FINANCIAL SERVICES CORP. | | 47.40 |
| | | VEHICLE SERVICE GROUP LLC | ROTARY FLEX MAX 414 LIFT | |
| | | | TOTAL: | |
| BLIC HEALTH | PUBLIC HEALTH | AMAZON.COM | WIRELESS MICROPHONE SYSTEM | 371.15 |
| | | | TABLECLOTHS/VASES/SHAMROCK | |
| | | | TOTAL: | 462.41 |
| N-DEPARTMENTAL | ARPA FUND | HAMPTON BY HILTON | LODGING:MAIN ST QTRLY TRAI | 105.58 |
| | | | LODGING:MAIN ST QTRLY TRAI | |
| | | CONFLUENCE, INC. | PROJECT 22263 COMP/PARKS M | |
| | | ,, | PROJECT 22263 COMP/PARKS M | |
| | | | TOTAL: | |
| N-DEPARTMENTAL | 2022 GO BONDS | MCCOWNGORDON CONSTRUCTION LLC | JAN 2023: PROJECT #1-07-18 | 302.129.45 |
| | 00 20020 | | TOTAL: | |
|)Ν-DEPARTMENTAT. | WATER/SEWER FUND | MO DEPT OF REVENUE | MISSOURI WITHHOLDING | 1,142.05 |
| | MILLIN OLWEIN FOND | FAMILY SUPPORT PAYMENT CENTER | DZEKUNSKAS CASE 41452523 | 120.00 |
| | | AFLAC | AFLAC PRETAX | 36.25 |
| | | | AFLAC PRETAX AFLAC-W2 DD PRETAX | 36.25 52.63 |
| | | | | |
| | | MISCELLANEOUS SMITH, ROBIN | 20-680787-02 | 65.54 |

| DEPARTMENT | FUND | VENDOR NAME | DESCRIPTION | AMOUNT |
|------------|------------------|---------------------------------|---|-----------|
| | | CARRIE MCDANIEL | 10-203600-05 | 135.76 |
| | | COMBINED INSURANCE | 10-214900-03 | 64.22 |
| | | COMBINED INSURANCE | 10-214901-02 | 14.22 |
| | | DEAN, GEORGIA | 10-247900-15 | 74.87 |
| | | DONNER, CURTIS L JR | 10-256250-10 | 65.54 |
| | | SCARBOROUGH, GWENDOL | 10-256270-09 | 31.08 |
| | | NELSON, JENNA | 10-367900-11 | 65.54 |
| | | DAVID L. ARNOLD CONS | 10-487438-00 | 11.44 |
| | | KERSHNER, NAOMI | 10-820040-01 | 83.67 |
| | | DUREN, CARMEN S | 10-820384-02 | 58.13 |
| | | MIDWEST PUBLIC RISK | DENTAL | 95.03 |
| | | MIDWEST FORLIC KISK | | |
| | | | OPEN ACCESS | 110.60 |
| | | | OPEN ACCESS | 365.73 |
| | | | HSA | 379.54 |
| | | | HSA | 646.54 |
| | | | HSA | 112.60 |
| | | | VISION | 6.40 |
| | | | VISION | 13.30 |
| | | | VISION | 26.30 |
| | | | VISION | 24.69 |
| | | HSA BANK | HSA - GRAIN VALLEY, MO | 62.58 |
| | | | HSA - GRAIN VALLEY, MO | 392.60 |
| | | CITY OF GRAIN VALLEY -FLEX | FLEX - DEPENDENT CARE | 226.75 |
| | | MISSIONSQUARE RETIREMENT | MISSIONSQUARE 457 % | 524.66 |
| | | | MISSIONSQUARE 457 | 458.34 |
| | | | MISSIONSQUARE ROTH IRA | 309.99 |
| | | INTERNAL REVENUE SERVICE | FEDERAL WH | 3,585.24 |
| | | | SOCIAL SECURITY | 2,211.25 |
| | | | MEDICARE | 517.15 |
| | | | TOTAL: | 12,090.23 |
| ATER | WATER/SEWER FUND | AAA DISPOSAL SERVICE INC | 25% FACILITIES MAINTENANCE | 45.00 |
| | | NETSTANDARD INC | Data Back-up | 440.00 |
| | | | Clarity Services | 704.52 |
| | | | Office 365 | 403.00 |
| | | PEREGRINE CORPORATION | BILL PRINT AND MAIL | 558.07 |
| | | | BILL PRINT AND MAIL | 88.10 |
| | | CITY OF INDEPENDENCE UTILITIES | 4201CCF 01/12-02/09 | 6,581.55 |
| | | MISSOURI LAGERS | MONTHLY CONTRIBUTIONS | 2,192.74 |
| | | MISSOURI VOCATIONAL ENTERPRISES | FLAT PLATE | 10.52 |
| | | ADVANCE AUTO PARTS | OIL FILTER/ROTT4TR/AIR FIL | |
| | | | | 173.36 |
| | | CTEC HOLDING CO LLC | WIPER TRANS CITY HALL | 1/3.36 |
| | | COMCAST - HIERARCY ACCT | | |
| | | | CITY HALL | 51.42 |
| | | | PW 36084 | 48.74 |
| | | | TYER RD | 49.94 |
| | | | PW 59845 | 74.75 |
| | | | PW 59845 | 123.31 |
| | | AMAZON.COM | FLASH DRIVES/SELF ADHESIVE | |
| | | OREILLY AUTOMOTIVE INC | WIPER BLADE | 8.00 |
| | | ORKIN | MARCH 2023 MAIN ST SERVICE | |
| | | | MARCH 2023 JAMES ROLLO SER | 34.40 |
| | | | | |
| | | THE UPS STORE | SHIPPING FEES | 49.16 |
| | | THE UPS STORE DELUXE | SHIPPING FEES QUICK ENTRY DEPOSIT TICKET | |
| | | | | |

03-16-2023 03:24 PM

COUNCIL REPORT

PAGE: 10

| DEPARTMENT | FUND | VENDOR NAME | DESCRIPTION | AMOUNT_ |
|------------|------------------|--|--|----------|
| | | HAMPEL OIL INC | FUEL | 295.16 |
| | | STREETWISE INC | PCMS 1500 VER-MAC FULL MAT | 7,738.00 |
| | | MENARDS - INDEPENDENCE | PIPE/HOSE CLAMP/COUPLING | 18.78 |
| | | SOUTHWEST AIRLINES | MARTIN: APWA CONF FLIGHTS | 181.59 |
| | | | TROSEN: APWA CONF FLIGHTS | 181.50 |
| | | MIDWEST PUBLIC RISK | DENTAL | 46.22 |
| | | | DENTAL | 182.79 |
| | | | OPEN ACCESS | 261.90 |
| | | | OPEN ACCESS | 727.05 |
| | | | HSA | 892.93 |
| | | | HSA | 902.14 |
| | | | HSA | 1,112.44 |
| | | | HSA | 219.06 |
| | | HSA BANK | HSA - GRAIN VALLEY, MO | 210.79 |
| | | NGA DAWA | HSA - GRAIN VALLEI, MO | 363.57 |
| | | | | |
| | | SC REALTY SERVICES | MAR 2023 JANITORIAL SERVIC | |
| | | MO DIVISION OF FIRE SAFETY | ELEVATOR CERTIFICATE RENEW | |
| | | KENNYCO INDUSTRIES | 2) 7.0 AH 12V BATTERY | 7.73 |
| | | SPIRE | 31111 - 405 JAMES ROLLO 40 | 258.99 |
| | | | 33333 - 624 JAMES ROLLO CT | 88.84 |
| | | | 41111 - 711 S MAIN ST 12% | 23.21 |
| | | | 81111 - 618 JAMES ROLLO CT | 223.41 |
| | | CINTAS CORPORATION # 430 | PW/WOLTZ UNIFORMS | 42.85 |
| | | PITNEY BOWES GLOBAL FINANCIAL SERVICES | QTRLY PYMNT 12/08/22-03/07 | 70.38 |
| | | MERCHANT SERVICES | MARCH 2023 MONTHLY FEES | 3,033.60 |
| | | QUALITY CUSTOM CONCEPTS INC | REPLACE DRIVEWAY SECTIONS | 6,932.36 |
| | | EJ EQUIPMENT INC | EQUIPMENT MAINTENANCE | 122.54 |
| | | COMCAST | FEB 2023 FIBER | 89.14 |
| | | | MAR 2023 FIBER | 89.14 |
| | | OAK GROVE RENTAL INC | DINGO/BUCKET/TRAILER/LOG C | 100.40 |
| | | QUIKTRIP #00259 | SMALL EQUIP FUEL | 7.26 |
| | | SCHULTE SUPPLY INC | BRASS SADDLES | 2,570.73 |
| | | | BRASS SADDLES | 975.10 |
| | | INTERNAL REVENUE SERVICE | SOCIAL SECURITY | 1,106.85 |
| | | | MEDICARE | 258.83 |
| | | AMERICAN MESSAGING SERVICES, LLC | SERVICE FROM 3/1/23-2/29/2 | 60.48 |
| | | GREATAMERICA FINANCIAL SERVICES CORP. | | |
| | | | MAR 2023 GFI LEASE | |
| | | | MAR 2023 GFI LEASE | |
| | | | MAR 2023 GFI LEASE | |
| | | VEHICLE SERVICE GROUP LLC | ROTARY FLEX MAX 414 LIFT | |
| | | | TOTAL: | — |
| SEWER | WATER/SEWER FUND | AAA DISPOSAL SERVICE INC | 25% FACILITIES MAINTENANCE | 45.00 |
| | | NETSTANDARD INC | Data Back-up | 440.00 |
| | | | Clarity Services | 704.52 |
| | | | Office 365 | 403.00 |
| | | PEREGRINE CORPORATION | BILL PRINT AND MAIL | |
| | | LENGVINE CONFORMITON | BILL PRINT AND MAIL BILL PRINT AND MAIL | |
| | | MISSOUDI INCEDS | MONTHLY CONTRIBUTIONS | |
| | | MISSOURI LAGERS MISSOURI VOCATIONAL ENTERPRISES | | 2,192.71 |
| | | | | |
| | | ADVANCE AUTO PARTS | OIL FILTER/ROTT4TR/AIR FIL | |
| | | CTEC HOLDING CO LLC | WIPER TRANS | 173.36 |
| | | COMCAST - HIERARCY ACCT | CITY HALL | 11.49 |
| | | | CITY HALL | 51.42 |
| | | | PW 36084 | 48.74 |

03-16-2023 03:24 PM

COUNCIL REPORT

| DEPARTMENT | FUND | VENDOR NAME | DESCRIPTION | AMOUNT |
|----------------|------------------|---|--|----------------------|
| | | | TYER RD | 49.94 |
| | | | PW 59845 | 74.75 |
| | | | PW 59845 | 123.32 |
| | | AMAZON.COM | FLASH DRIVES/SELF ADHESIVE | 5.44 |
| | | OREILLY AUTOMOTIVE INC | WIPER BLADE | 8.00 |
| | | ORKIN | MARCH 2023 MAIN ST SERVICE | 14.04 |
| | | ORNIN | MARCH 2023 JAMES ROLLO SER | 34.40 |
| | | | | |
| | | THE UPS STORE | SHIPPING FEES | 49.16 |
| | | DELUXE | QUICK ENTRY DEPOSIT TICKET | 111.62 |
| | | STEVEN SMITH | 2500) #10 WINDOW ENVELOPES | 105.00 |
| | | HAMPEL OIL INC | FUEL | 295.16 |
| | | STREETWISE INC | PCMS 1500 VER-MAC FULL MAT | 7,738.00 |
| | | SOUTHWEST AIRLINES | MARTIN: APWA CONF FLIGHTS | 181.59 |
| | | | TROSEN: APWA CONF FLIGHTS | 181.50 |
| | | MIDWEST PUBLIC RISK | DENTAL | 46.21 |
| | | | DENTAL | 181.67 |
| | | | OPEN ACCESS | 261.90 |
| | | | OPEN ACCESS | 702.85 |
| | | | HSA | 892.92 |
| | | | HSA | 902.15 |
| | | | HSA | 1,112.42 |
| | | | HSA | 219.05 |
| | | HSA BANK | HSA - GRAIN VALLEY, MO | 210.76 |
| | | | HSA - GRAIN VALLEY, MO | 363.56 |
| | | SC REALTY SERVICES | MAR 2023 JANITORIAL SERVIC | 212.45 |
| | | | | |
| | | MO DIVISION OF FIRE SAFETY | ELEVATOR CERTIFICATE RENEW | 3.09 |
| | | KENNYCO INDUSTRIES | 2) 7.0 AH 12V BATTERY | 7.73 |
| | | SPIRE | 31111 - 405 JAMES ROLLO 40 | 258.99 |
| | | | 33333 - 624 JAMES ROLLO CT | 88.84 |
| | | | 41111 - 711 S MAIN ST 12% | 23.21 |
| | | | 81111 - 618 JAMES ROLLO CT | 223.41 |
| | | CINTAS CORPORATION # 430 | PW/WOLTZ UNIFORMS | 42.85 |
| | | PITNEY BOWES GLOBAL FINANCIAL SERVICES | QTRLY PYMNT 12/08/22-03/07 | 70.38 |
| | | MERCHANT SERVICES | MARCH 2023 MONTHLY FEES | 3,033.60 |
| | | QUALITY CUSTOM CONCEPTS INC | REPLACE SIDEWALK - SW ABAR | 1,081.12 |
| | | EJ EQUIPMENT INC | EQUIPMENT MAINTENANCE | 122.54 |
| | | COMCAST | FEB 2023 FIBER | 89.14 |
| | | | MAR 2023 FIBER | 89.14 |
| | | OAK GROVE RENTAL INC | DINGO/BUCKET/TRAILER/LOG C | 100.40 |
| | | QUIKTRIP #00259 | SMALL EQUIP FUEL | 7.26 |
| | | INTERNAL REVENUE SERVICE | SOCIAL SECURITY | 1,104.36 |
| | | | MEDICARE | 258.26 |
| | | AMERICAN MESSAGING SERVICES, LLC | SERVICE FROM 3/1/23-2/29/2 | 60.48 |
| | | GREATAMERICA FINANCIAL SERVICES CORP. | | 94.80 |
| | | | MAR 2023 GFI LEASE | |
| | | | MAR 2023 GFI LEASE | |
| | | | MAR 2023 GFI LEASE | |
| | | | | |
| | | VEHICLE SERVICE GROUP LLC | ROTARY FLEX MAX 414 LIFT TOTAL: | |
| N-DEPARTMENTAL | POOLED CASH FUND | VISA-CARD SERVICES 1184 | VISA-CARD SERVICES 1184 | 390.49 |
| | | VISA-CARD SERVICES 1325 | VISA-CARD SERVICES 1325 | 1,700.96 |
| | | VISA-CARD SERVICES 9016 | VISA-CARD SERVICES 9016 | 1,042.56 |
| | | | | _, |
| | | | VIQA_CAPN GEDVITCES 1700 | 1 000 00 |
| | | VISA-CARD SERVICES 5010 VISA-CARD SERVICES 1788 VISA-CARD SERVICES 1739 | VISA-CARD SERVICES 1788 VISA-CARD SERVICES 1739 | 1,089.96 1,449.14 |

03-16-2023 03:24 PM

COUNCIL REPORT

PAGE: 12

| 03 10 2023 03.24 IM | | COONCIE REFORT | | 1700. 12 | |
|---------------------|------|------------------------------|-----------------|-------------------------|-----------|
| DEPARTMENT | FUND | VENDOR NAME | | DESCRIPTION | AMOUNT_ |
| | | | | | |
| | | VISA-CARD SERVICES | 9321 | VISA-CARD SERVICES 9321 | 1,051.45 |
| | | VISA-CARD SERVICES | 1846 | VISA-CARD SERVICES 1846 | 613.78 |
| | | VISA-CARD SERVICES | 1853 | VISA-CARD SERVICES 1853 | 996.63 |
| | | | | TOTAL: | 10,564.47 |
| | | | | | |
| | | ================= FUND TOTAL | S ============= | | |
| | | 100 GENERAL FUND | 161,937.17 | | |
| | | 200 PARK FUND | 28,315.09 | | |
| | | 210 TRANSPORTATION | 15,020.82 | | |
| | | 230 PUBLIC HEALTH | 462.41 | | |
| | | 285 ARPA FUND | 31,288.73 | | |
| | | 291 2022 GO BONDS | 302,129.45 | | |
| | | 600 WATER/SEWER FUND | 97,939.21 | | |
| | | 999 POOLED CASH FUND | 10,564.47 | | |

GRAND TOTAL: 647,657.35

TOTAL PAGES: 12

SELECTION CRITERIA

| SELECTION OPTIONS | |
|-------------------|------------------------------------|
| VENDOR SET: | 01-CITY OF GRAIN VALLEY |
| VENDOR: | All |
| CLASSIFICATION: | All |
| BANK CODE: | All |
| ITEM DATE: | 3/04/2023 THRU 3/16/2023 |
| ITEM AMOUNT: | 99,999,999.00CR THRU 99,999,999.00 |
| GL POST DATE: | 0/00/0000 THRU 99/99/9999 |
| | 0/00/0000 THRU 99/99/9999 |
| PAYROLL SELECTION | |
| PAYROLL EXPENSES: | NO |
| EXPENSE TYPE: | N/A |
| | 0/00/0000 THRU 99/99/9999 |
| PRINT OPTIONS | |
| PRINT DATE: | None |
| SEQUENCE: | By Department |
| DESCRIPTION: | Distribution |
| GL ACCTS: | NO |
| REPORT TITLE: | COUNCIL REPORT |
| SIGNATURE LINES: | 0 |
| PACKET OPTIONS | |
| INCLUDE REFUNDS: | YES |
| INCLUDE OPEN ITEM | :YES |
| | |
| 1 | |

Resolutions

| | CITY OF GRAIN VALLEY BOARD OF ALDERMEN AGENDA ITEM | | | | | |
|---------------------------------------|---|------------------|--|--|--|--|
| MEETING DATE | 03/27/2023 | | | | | |
| BILL NUMBER | R23-29 | | | | | |
| AGENDA TITLE | A RESOLUTION BY THE BOARD OF ALDERMEN OF THE CITY OF GRAIN VALLEY TO CENSURE ALDERMAN DALE ARNOLD | | | | | |
| REQUESTING DEPARTMENT | Legal Department | | | | | |
| PRESENTER | Joe Lauber, City Attorney | | | | | |
| FISCAL INFORMATION | Cost as recommended: | \$ | | | | |
| | Budget Line Item: | \$ | | | | |
| | Balance Available: | \$ | | | | |
| | New Appropriation Required: | []Yes[]No | | | | |
| PURPOSE | To consider censure Alder | rman Dale Arnold | | | | |
| BACKGROUND | | | | | | |
| SPECIAL NOTES | This is not eligible for clos | ed session. | | | | |
| ANALYSIS | | | | | | |
| PUBLIC INFORMATION PROCESS | | | | | | |
| BOARD OR COMMISSION RECOMMENDATION | | | | | | |
| DEPARTMENT RECOMMENDATION | | | | | | |
| REFERENCE DOCUMENTS ATTACHED | Resolution | | | | | |

STATE OF MISSOURI

March 27, 2023

RESOLUTION NUMBER <u>R23-29</u>

A RESOLUTION BY THE BOARD OF ALDERMEN OF THE CITY OF GRAIN VALLEY TO CENSURE ALDERMAN DALE ARNOLD

WHEREAS, the Board of Aldermen of the City of Grain Valley are authorized to meet in closed session by Section 610.021(3) RSMo. to discuss legal action, causes of action and litigation and to receive advice from their attorney; and

WHEREAS, on January 9, 2023, the Board of Aldermen did lawfully meet in closed session to discuss legal action, causes of action and litigation and to receive advice from their attorney; and

WHEREAS, Alderman Dale Arnold was present at that closed meeting; and

WHEREAS, on January 19, 2023, a case styled State ex. rel. Grain Valley, Missouri v. Jackson County Board of Election Commissioners, et. al. was filed on the City of Grain Valley's behalf in the Circuit Court of Jackson County, Missouri at Independence; and

WHEREAS, at 4:01 p.m. on February 14, 2023, Judge Marco Roldan filed his Judgment Denying Petition for Writ of Mandamus in the case; and

WHEREAS, the City had thirty days to determine whether to appeal Judge Roldan's decision once it had been issued; and

WHEREAS, on or about the morning of February 15 or 16, 2023, Alderman Arnold telephoned the Jackson County Board of Election Commissioners, an adverse party in the litigation, to discuss the still-pending litigation and disclosed details of the closed session without the authority to do so; and

WHEREAS, in his discussions with the Board of Elections Mr. Arnold identified himself as an Alderman, but did not clearly state that he was not calling for, or speaking on behalf of, the City; and

WHEREAS, Alderman Arnold did not request or receive permission of the Board of Aldermen, City Administrator, or City Attorney before telephoning the Jackson County Board of Election Commissioners; and

WHEREAS, at 5:22 p.m. on February 15, 2023, the City Attorney's office sent a confidential e-mail to inform the City Administrator and Deputy City Administrator to inform them of the outcome of the case and to provide options for the Board to consider going forward; and

WHEREAS, at 11:15 a.m. on February 16, 2023, the confidential e-mail was forwarded to the Mayor and Board of Aldermen for their information; and

WHEREAS, following the January 9, 2023, meeting, Alderman Arnold did disclose to Mr. Charles Johnston details of that closed session, including that a vote was taken, and that Alderman Arnold was not in favor of the matter voted upon, which were subsequently republished on social media by Mr. Johnston; and

WHEREAS, Alderman Arnold did not request or receive permission of the Board of Aldermen before disclosing the matter of the Board of Aldermen's vote and Alderman Arnold's position on the vote that occurred in a lawful executive (closed) session of the Board of Aldermen to Mr. Johnston; and

WHEREAS, pursuant to Section 610.021.1, RSMo., the Board of Aldermen may close meetings, records, and votes to the extent that they relate to "Legal actions, causes of action or litigation involving a public governmental body and any confidential or privileged communications between a public governmental body or its representatives and its attorneys". Such "minutes, records, and votes shall be made public upon final disposition of the matter voted upon...."; and

WHEREAS, the Board of Aldermen did not vote on whether to appeal Judge Roldan's decision prior to the expiration of time to do so, which was Thursday, March 16, 2023; and

WHEREAS, the matter voted upon by the Board of Aldermen on January 9, 2023, did not reach a final disposition until March 16, 2023; and

WHEREAS, City Code Section 115.160 states that "no member of the Board of Aldermen shall directly interfere with the conduct of any department or duties of employees subordinate to the City Administrator except at the express direction of the Board of Aldermen, or with the approval of the City Administrator."; and

WHEREAS, the Board wishes to express its condemnation of the conduct and make clear that all City officials are bound to abide by Missouri law.

NOW THEREFORE, BE IT RESOLVED by the Board of Aldermen of the City of Grain Valley, Missouri as follows:

SECTION 1: The Board hereby adopts and incorporates the facts stated in the above recitals.

SECTION 2: The Board believes that each member of the Board owes a duty to the Board as a whole not to reveal the discussions of closed session so long as that information remains lawfully closed. The Board further believes that revealing closed information shows disrespect to the Board of Aldermen as a group and to its members individually. By violating the trust placed upon him as a member of the Board of Aldermen, Alderman Arnold failed to act in a professional and circumspect manner, bringing disrespect upon himself and the City of Grain Valley.

SECTION 3: The Board believes that by telephoning the Jackson County Board of Election Commissioners, an adverse party to the City in litigation that had not reached its final disposition, without express direction of the Board of Aldermen, or without the approval of the City Administrator, Alderman Arnold committed the offense of interference as provided in City Code Section 115.160.

SECTION 4: The Board hereby censures Alderman Dale Arnold for his conduct as set out herein.

SECTION 5: That the Board calls on Alderman Dale Arnold to refrain from such behavior in the future and act in a manner which is in accordance with Missouri law.

PASSED and APPROVED, via voice vote this _____ Day of _____, 2023.

Mike Todd Mayor

ATTEST:

Jamie Logan City Clerk

Ordinances

| CITY OF GRAIN VALLEY BOARD OF ALDERMEN AGENDA ITEM | | | | | |
|---|---|---|--|--|--|
| MEETING DATE | 3/13/2023 | | | | |
| BILL NUMBER | B23-09 | | | | |
| AGENDA TITLE | AN ORDINANCE TO AMEND THE FUTURE LAND USE MAP IN THE 2014 COMPREHENSIVE PLAN | | | | |
| REQUESTING DEPARTMENT | COMMUNITY DEVELOP | MENT DEPARTMENT | | | |
| PRESENTER | Mark Trosen, Director | | | | |
| FISCAL INFORMATION | Cost as recommended: | N/A | | | |
| | Budget Line Item: | N/A | | | |
| | Balance Available | N/A | | | |
| | New Appropriation Required: | [] Yes [X] No | | | |
| PURPOSE | | prehensive Plan Future Land 1.5-acre area from Single Family | | | |
| BACKGROUND | The City's Comprehensive | e Plan was approved in 2014. | | | |
| SPECIAL NOTES | None | | | | |
| ANALYSIS | Please refer to Staff Repo | ort | | | |
| PUBLIC INFORMATION PROCESS | Public notice was given in the Examiner and by letter to property owners of record within 185 feet of the proposed future land use map amendment. | | | | |
| BOARD OR COMMISSION RECOMMENDATION | The Planning and Zoning Commission held a public hearing on February 8, 2023. The Commission unanimously voted to recommend approval to the BOA. | | | | |
| DEPARTMENT RECOMMENDATION | Staff Recommends Appro | oval. | | | |
| REFERENCE DOCUMENTS ATTACHED | | Future Land Use Map Exhibit, ive Plan Preferred Land Use | | | |

STATE OF MISSOURI

BILL NO. <u>B23-09</u>

ORDINANCE NO. SECOND READING FIRST READING

March 13, 2023 (6-0)

AN ORDINANCE TO AMEND THE FUTURE LAND USE MAP IN THE 2014 COMPREHENSIVE PLAN

WHEREAS, the Mayor and the Board of Aldermen are committed to the development of the City; and

WHEREAS, the City adopted the Comprehensive Plan in 2014; and

WHEREAS, the Future Land Use Map, commonly referred to as the Preferred Land Use Plan, is within the 2014 Comprehensive Plan; and

WHEREAS, Section 400.335 of the City's Code of Ordinances provides the process to amend the Comprehensive Plan Future Land Use Map; and

WHEREAS, the Planning and Zoning Commission held a public hearing on Wednesday, February 8, 2023 and unanimously voted to recommend approval on the request from JAC'D, LLC to approve the map amendment.

NOW THEREFORE, BE IT ORDAINED by the Board of Aldermen of the City of Grain Valley, Missouri as follows:

- **SECTION 1:** The Board of Aldermen approves the Amendment to the Comprehensive Plan Future Land Use Map as shown in Exhibit A from Single Family to Business Park.
- **SECTION 2:** The Board of Aldermen instructs the Director of Community Development to prepare an updated Future Land Use Map reflecting such changes with a note in legend describing the date of the change and the previous land use classification.
- **SECTION 3:** This ordinance shall be in full force and effect from and after its passage by the Board of Aldermen and approval by the Mayor.

| Read two times and PASSED by the Board of Aldermen this _ | day of | , <u>2023,</u> the |
|---|--------|--------------------|
| aye and nay votes being recorded as follows: | | |
| | | |

| ALDERMAN ARNOLD | ALDERMAN BASS | |
|------------------|------------------|--|
| ALDERMAN CLEAVER | ALDERMAN KNOX | |
| ALDERMAN MILLS | ALDERMAN SKINNER | |

Mayor _____ (in the event of a tie only)

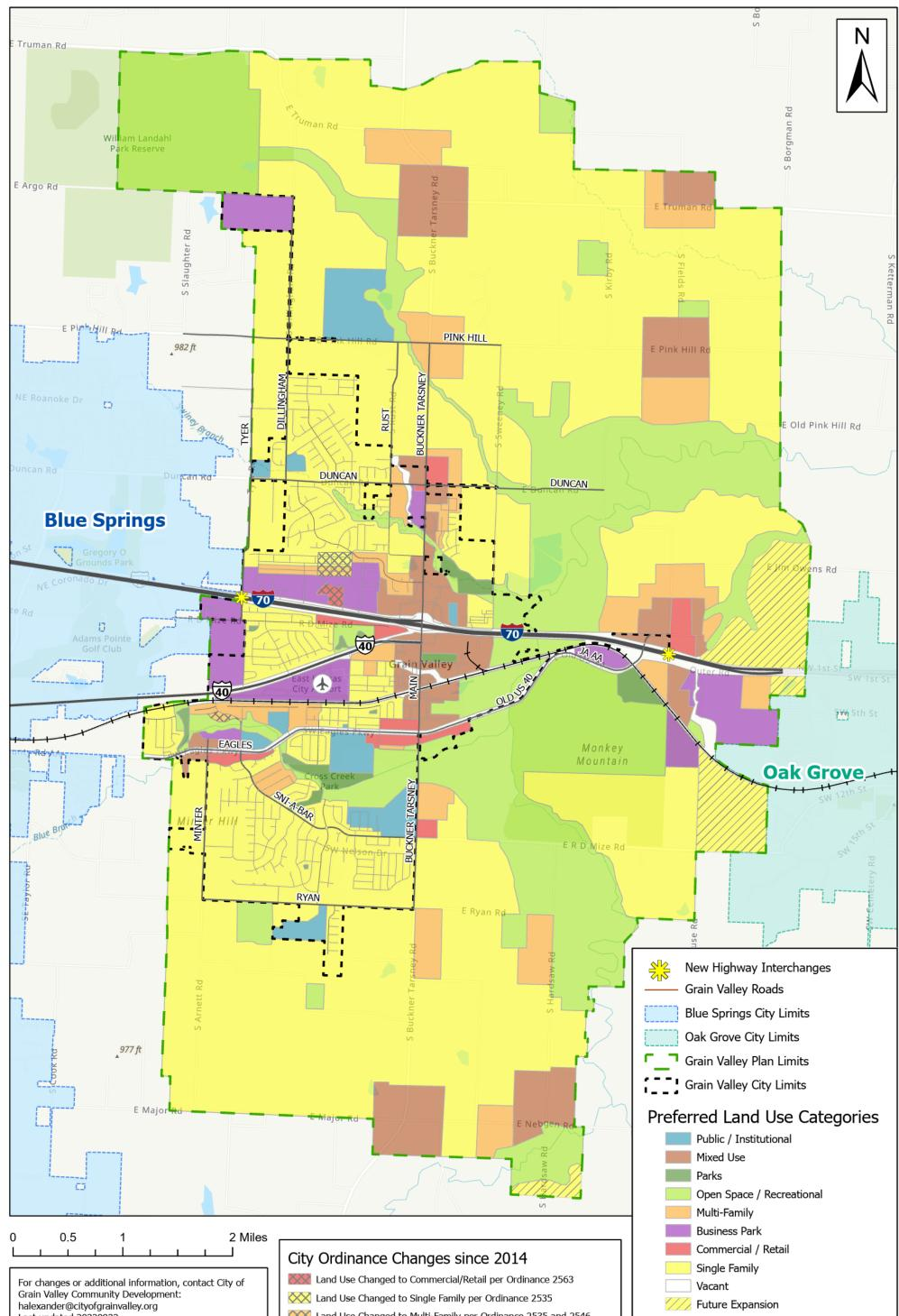
Approved as to form:

Lauber Municipal Law City Attorney Mike Todd Mayor

ATTEST:

Jamie Logan City Clerk

PREFERRED LAND USE PLAN - April 2014 Including Ordinance Changes up to September 26, 2022



Last updated 20220923

- Kand Use Changed to Multi-Family per Ordinance 2535 and 2546

| Grain Valley Community Development Seymour Road north of McQuerry 01/10/2023 - 01/09/2024 Planning and Zoning | | | | Printee | d: 01/10/2023 |
|---|--------------|----------|--|-----------------|------------------------|
| | | | 74794 5e311040-905f-11ed-9145-e7662327d | | 7479492 7662327d806 |
| General | Jiiiig | | | | A ativa |
| Under Review | | | | | Active |
| Application R | eview Stat | us | | | |
| Pre-Review | Approved | | | | 0.1.100.100.000 |
| Planning and Zoning | Not Reviewed | | | | 01/09/2023 |
| Final-Review | Not Reviewed | | | | |
| Fees | | | Paymen | ts | |
| COMP PLAN AMEND | MENT | \$500.00 | 01/10/2023 | Card Visa *1182 | \$500.00 |
| Subtotal | | \$500.00 | Total Paid | | \$500.00 |
| Amount Paid | | \$500.00 | | | |
| Total Due | | \$0.00 | | | |
| Application Fo | orm Data | | | | |
| (Empty fields are not in | ncluded) | | | | |
| First Name STEVEN | | | | | |
| Last Name WARGER | | | | | |
| Phone Number (816) 769-6132 | | | | | |
| Fmail | | | | | |

Email stevewarger@gmail.com

Do you have an additional contact person? **No**

Project Street Address

Seymour Road north of McQuerry

City

GRAIN VALLEY

State

МО

Zip Code

64029

Lot #

1

Subdivision

Proposed M-1P

Zoning District

R-1 Single-Family Residential District

First Name

Dave

Last Name Smith JAC D LLC

Phone Number (816) 215-8294

Street Address 6603 S Stillhouse Road

City

Oak Grove

State MO

Zip Code **64075**

Please upload a map showing the current designated property use

CREEKSIDE VILLAGE R-1P 2023.01.09.docx

CREEKSIDE VILLAGE M-1P 2023.01.09.docx

CREEKSIDE VILLAGE OVERALL 2023.01.09.docx

J-22350 PRELIM PLAT-PRELIM DEV PLAN.pdf

J-22350 PRELIM PLAT-FUTURE LAND USE.pdf

Please upload a map showing proposed future designation of property it is included above PDF would not upload here

What type of project is this?

Future Land Use Map

Please provide a description of the project

This is to rezone an existing R-1 site fo M-1P for 4 commercial buildings off of Seymour Road north of McQuerry Road

Company Name Warger Associates LLC

Street Address
6127 NW PINE RIDGE CIR

City PARKVILLE State MO Zip Code 64152

Signature

I understand and agree that as a condition to the issuance of this permit the permittee shall agree to defend, indemnify, and hold harmless the City, its officers, employees, and agents, from any and all suits, claims, or liabilities caused by or arising out of any use authorized by any such permit. I hereby certify that I have read and examined this application and know the same to be true and correct. All provisions of laws and ordinances governing this type of work will be complied with. The granting of a permit does not presume to give authority to violate or cancel the provisions of any other state or local law regulating construction and that I make this statement under penalty of perjury.

Steven M Warger - Invalid date



State of Missouri

John R. Ashcroft, Secretary of State Corporations Division

PO Box 778 / 600 W. Main St., Rm. 322 Jefferson City, MO 65102

Articles of Organization

(Submit with filing fee of \$105.00)

1. The name of the limited liability company is

JAC'D, LLC

(Must include "Limited Liability Company," "Limited Company," "LC," "L.C.," "L.C.," or "LLC")

2. The purpose(s) for which the limited liability company is organized:

1. To buy, sell, develop, lease and manage real property; and

2.2. To transact any or all lawful business for which a limited liability company may be organized under the laws of the State of Missouri.

3. The name and address of the limited liability company's registered agent in Missouri is:

| (| Charles Colby | | | | |
|--------------|---|---|--------------------------|--------------------------|------------------------------|
| I | /ifquain | 30806 E Argo Rd | | Grain Vall | ey, MO 64029-9479 |
| | Name | Street Address: May not use PO Box unless street ad | ldress also provided | City/State/Zip |) |
| 4. | The management of the | limited liability company is vested in: | □ managers | ⊠ members | (check one) |
| 5. | The events, if any, on wh | hich the limited liability company is to dis | solve or the numb | er of years the limit | ited liability company is to |
| | | any number or perpetual: Perpetual | | 2 | 5 1 5 |
| | | this question could cause possible tax consequence | s, you may wish to cor | sult with your attorney | or accountant) |
| | | | | | |
| 6. | The name(s) and street a | ddress(es) of each organizer (PO box may on | lv be used in addition t | to a physical street add | ress). |
| | | (Organizer(s) are not required to be m | | | |
| Name Address | | Address | | | City/State/Zip |
| | | | | | Grain Valley MO 64029- |
| 7 | Vifquain, Charles Colby 30806 E Argo Rd | | | | 9479 |
| | * | · · · · · · · · · · · · · · · · · · · | | | |

7. Series LLC (OPTIONAL) Pursuant to Section 347.186, the limited liability company may establish a designated series in its operating agreement. The names of the series must include the full name of the limited liability company and are the following:

New Series:

□ The limited liability company gives notice that the series has limited liability.

New Series:

 \Box The limited liability company gives notice that the series has limited liability.

New Series:

□ The limited liability company gives notice that the series has limited liability.

(Each separate series must also file an Attachment Form LLC 1A.)

8. Principal Office Address (OPTIONAL) of the limited liability company (PO Box may only be used in addition to a physical street address):

Grain Valley, MO 64029-9479

Address (PO Box may only be used in conjunction with a physical street address)

City/State/Zip

9. The effective date of this document is the date it is filed by the Secretary of State of Missouri unless a future date is otherwise indicated: : 8/11/2022

(Date may not be more than 90 days after the filing date in this office)

In Affirmation thereof, the facts stated above are true and correct:

(The undersigned understands that false statements made in this filing are subject to the penalties provided under Section 575.040, RSMo) **All organizers must sign:**

Charles Colby Vifquain Organizer Signature CHARLES COLBY VIFQUAIN Printed Name 08/10/2022

Date of Signature

STATE OF MISSOURI

John R. Ashcroft Secretary of State

CERTIFICATE OF ORGANIZATION

WHEREAS,

JAC'D, LLC LC014397898

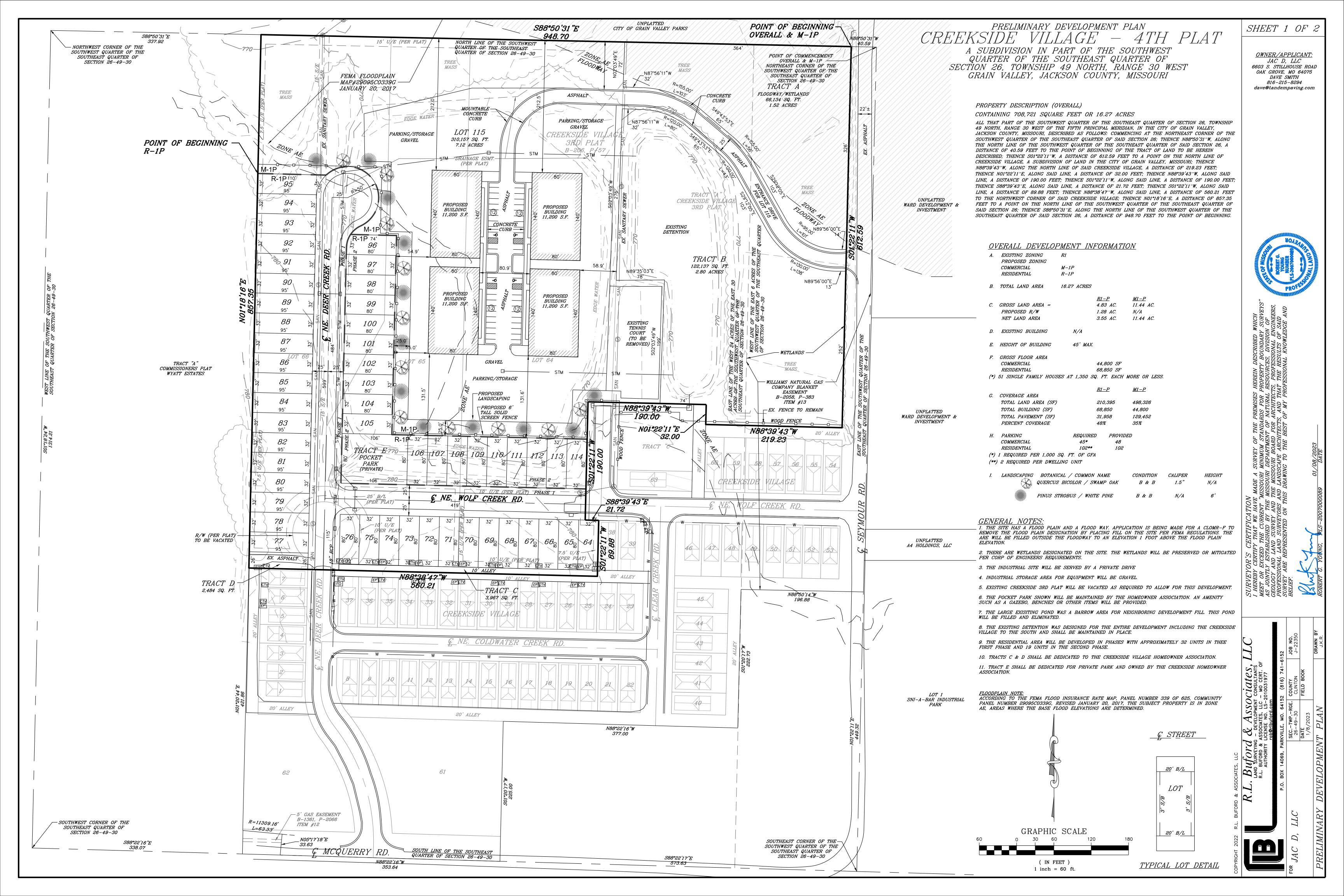
filed its Articles of Organization with this office on the 10th day of August, 2022, and that filing was found to conform to the Missouri Limited Liability Company Act.

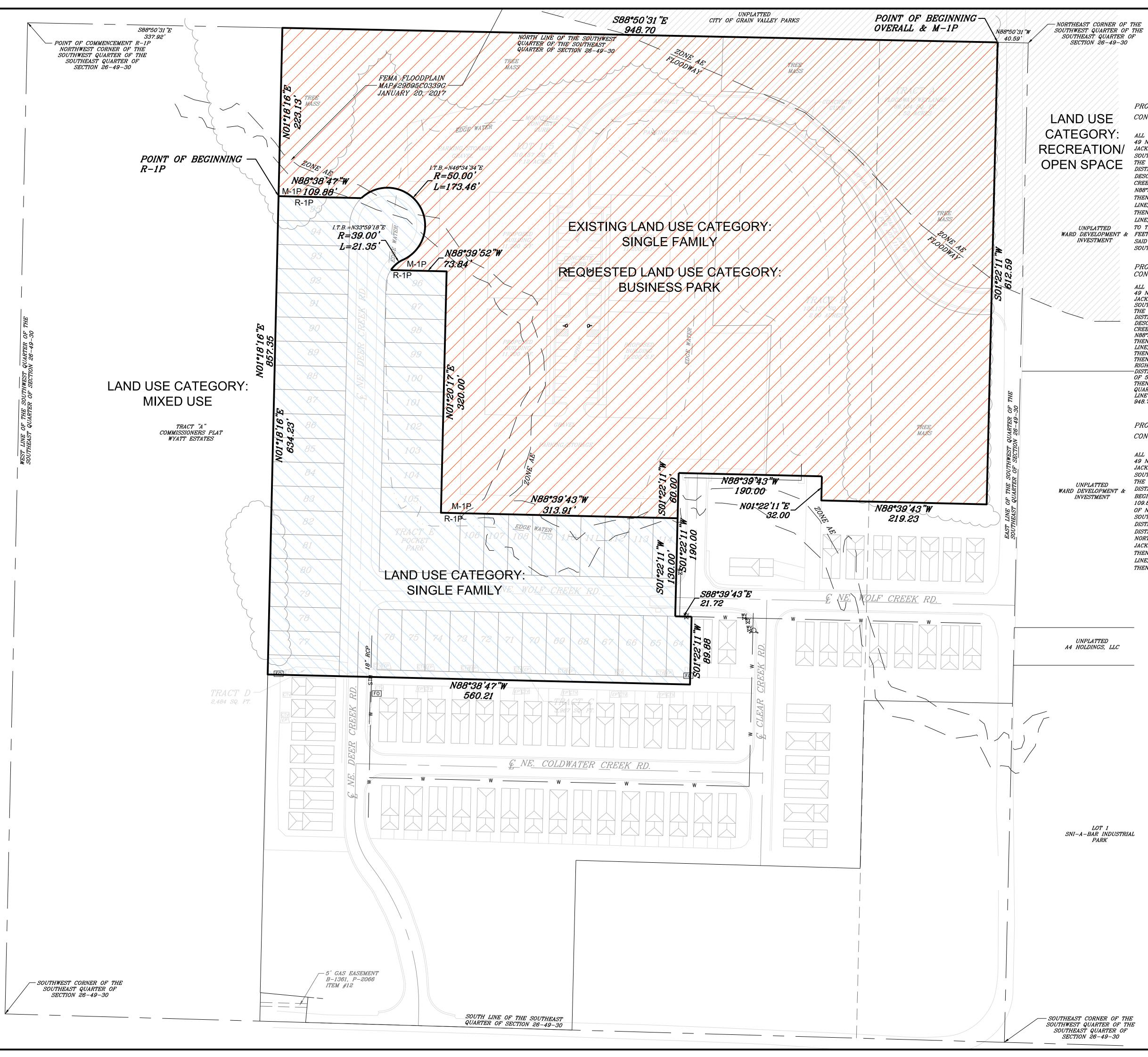
NOW, THEREFORE, I, John R. Ashcroft, Secretary of State of the State of Missouri, do by virtue of the authority vested in me by law, do certify and declare that on the 10th day of August, 2022, the above entity is a Limited Liability Company, organized in this state and entitled to any rights granted to Limited Liability Companies.

IN TESTIMONY WHEREOF, I hereunto set my hand and cause to be affixed the GREAT SEAL of the State of Missouri. Done at the City of Jefferson, this 10th day of August, 2022.

Effective Date: August 11, 2022









PROPERTY DESCRIPTION (OVERALL)

CONTAINING 708,721 SQUARE FEET OR 16.27 ACRES

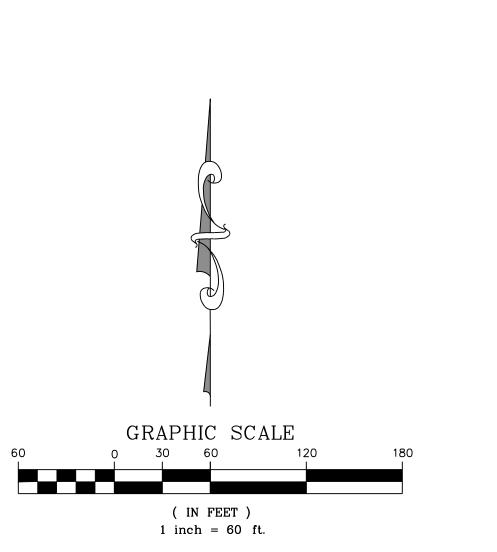
ALL THAT PART OF THE SOUTHWEST QUARTER OF THE SOUTHEAST QUARTER OF SECTION 26, TOWNSHIP 49 NORTH, RANGE 30 WEST OF THE FIFTH PRINCIPAL MERIDIAN, IN THE CITY OF GRAIN VALLEY, JACKSON COUNTY, MISSOURI, DESCRIBED AS FOLLOWS: COMMENCING AT THE NORTHEAST CORNER OF THE SOUTHWEST QUARTER OF THE SOUTHEAST QUARTER OF SAID SECTION 26; THENCE N88°50'31"W, ALONG THE NORTH LINE OF THE SOUTHWEST QUARTER OF THE SOUTHEAST QUARTER OF SAID SECTION 26, A DISTANCE OF 40.59 FEET TO THE POINT OF BEGINNING OF THE TRACT OF LAND TO BE HEREIN DESCRIBED; THENCE SOI°22'11"W, A DISTANCE OF 612.59 FEET TO A POINT ON THE NORTH LINE OF CREEKSIDE VILLAGE, A SUBDIVISION OF LAND IN THE CITY OF GRAIN VALLEY, MISSOURI; THENCE N88°39'43"W, ALONG THE NORTH LINE OF SAID CREEKSIDE VILLAGE, A DISTANCE OF 219.23 FEET; THENCE NOI°22'11"E, ALONG SAID LINE, A DISTANCE OF 32.00 FEET; THENCE N88°39'43"W, ALONG SAID LINE, A DISTANCE OF 190.00 FEET; THENCE SOI°22'11"W, ALONG SAID LINE, A DISTANCE OF 190.00 FEET; THENCE S88°39'43"E, ALONG SAID LINE, A DISTANCE OF 21.72 FEET; THENCE S01°22'11"W, ALONG SAID LINE, A DISTANCE OF 89.88 FEET; THENCE N88°38'47"W, ALONG SAID LINE, A DISTANCE OF 560.21 FEET TO THE NORTHWEST CORNER OF SAID CREEKSIDE VILLAGE; THENCE NOI°18'16"E, A DISTANCE OF 857.35 WARD DEVELOPMENT & FEET TO A POINT ON THE NORTH LINE OF THE SOUTHWEST QUARTER OF THE SOUTHEAST QUARTER OF SAID SECTION 26; THENCE S88°50'31"E, ALONG THE NORTH LINE OF THE SOUTHWEST QUARTER OF THE SOUTHEAST QUARTER OF SAID SECTION 26, A DISTANCE OF 948.70 FEET TO THE POINT OF BEGINNING.

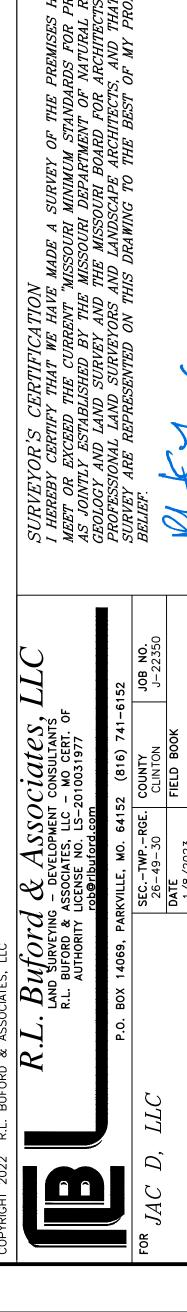
PROPERTY DESCRIPTION (M-1P ZONING) CONTAINING 498,326 SQUARE FEET OR 11.44 ACRES

ALL THAT PART OF THE SOUTHWEST QUARTER OF THE SOUTHEAST QUARTER OF SECTION 26, TOWNSHIP 49 NORTH, RANGE 30 WEST OF THE FIFTH PRINCIPAL MERIDIAN, IN THE CITY OF GRAIN VALLEY, JACKSON COUNTY, MISSOURI, DESCRIBED AS FOLLOWS: COMMENCING AT THE NORTHEAST CORNER OF THE SOUTHWEST QUARTER OF THE SOUTHEAST QUARTER OF SAID SECTION 26, THENCE N88°50'31"W, ALONG THE NORTH LINE OF THE SOUTHWEST QUARTER OF THE SOUTHEAST QUARTER OF SAID SECTION 26, A DISTANCE OF 40.59 FEET TO THE POINT OF BEGINNING OF THE TRACT OF LAND TO BE HEREIN DESCRIBED; THENCE SOI°22'11"W, A DISTANCE OF 612.59 FEET TO A POINT ON THE NORTH LINE OF CREEKSIDE VILLAGE, A SUBDIVISION OF LAND IN THE CITY OF GRAIN VALLEY, MISSOURI; THENCE N88°39'43"W, ALONG THE NORTH LINE OF SAID CREEKSIDE VILLAGE, A DISTANCE OF 219.23 FEET; THENCE NOIº22'11"E, ALONG SAID LINE, A DISTANCE OF 32.00 FEET; THENCE N88°39'43"W, ALONG SAID LINE, A DISTANCE OF 190.00 FEET; THENCE S01°22'11"W, ALONG SAID LINE, A DISTANCE OF 60.00 FEET; THENCE N88°39'43"W, A DISTANCE OF 313.91 FEET; THENCE NO1°20'17"E, A DISTANCE OF 320.00 FEET; THENCE N88°39'52"W, A DISTANCE OF 73.84 FEET; THENCE NORTHEASTERLY ALONG A CURVE TO THE RIGHT HAVING AN INITIAL TANGENT BEARING OF N33*59 18"E AND A RADIUS OF 39.00 FEET, AN ARC -DISTANCE OF 21.35 FEET; THENCE NORTHERLY ALONG A REVERSE CURVE TO THE LEFT HAVING A RADIUS OF 50.00 FEET, AN ARC DISTANCE OF 173.46 FEET; THENCE N88°38'47"W, A DISTANCE OF 109.88 FEET; THENCE NOI°18'16"E, A DISTANCE OF 223.13 FEET TO A POINT ON THE NORTH LINE OF THE SOUTHWEST QUARTER OF THE SOUTHEAST QUARTER OF SAID SECTION 26; THENCE S88°50'31"E, ALONG THE NORTH LINE OF THE SOUTHWEST QUARTER OF THE SOUTHEAST QUARTER OF SAID SECTION 26, A DISTANCE OF 948.70 FEET TO THE POINT OF BEGINNING.

PROPERTY DESCRIPTION (R-1P ZONING) CONTAINING 210,395 SQUARE FEET OR 4.83 ACRES

ALL THAT PART OF THE SOUTHWEST QUARTER OF THE SOUTHEAST QUARTER OF SECTION 26, TOWNSHIP 49 NORTH, RANGE 30 WEST OF THE FIFTH PRINCIPAL MERIDIAN, IN THE CITY OF GRAIN VALLEY, JACKSON COUNTY, MISSOURI, DESCRIBED AS FOLLOWS: COMMENCING AT THE NORTHWEST CORNER OF THE SOUTHWEST QUARTER OF THE SOUTHEAST QUARTER OF SAID SECTION 26; THENCE S88°50'31"E, ALONG THE NORTH LINE OF THE SOUTHWEST QUARTER OF THE SOUTHEAST QUARTER OF SAID SECTION 26, A DISTANCE OF 337.92 FEET; THENCE SOI°18'16"W, A DISTANCE OF 223.13 FEET TO THE POINT OF BEGINNING OF THE TRACT OF LAND HEREIN TO BE DESCRIBED; THENCE S88°38'47"E, A DISTANCE OF 109.88 FEET: THENCE EASTERLY ALONG A CURVE TO THE RIGHT HAVING AN INITIAL TANGENT BEARING OF N46°34'34"E AND A RADIUS OF 50.00 FEET, AN ARC DISTANCE OF 173.46 FEET; THENCE SOUTHWESTERLY ALONG A REVERSE CURVE TO THE LEFT HAVING A RADIUS OF 39.00 FEET, AN ARC DISTANCE OF 21.35 FEET; THENCE S88°39'52"E, A DISTANCE OF 73.84 FEET; THENCE S01°20'17"W, A DISTANCE OF 320.00 FEET: THENCE S88°39'43"E, A DISTANCE OF 313.91 FEET TO A POINT ON THE NORTHERLY LINE OF CREEKSIDE VILLAGE, A SUBDIVISION OF LAND IN THE CITY OF GRAIN VALLEY, JACKSON COUNTY, MISSOURI; THENCE SO1°22'11"W, ALONG SAID LINE, A DISTANCE OF 130.00 FEET; THENCE S88°39'43"E, ALONG SAID LINE, A DISTANCE OF 21.72 FEET; THENCE S01°22'11"W, ALONG SAID LINE, A DISTANCE OF 89.88 FEET; THENCE N88°38'47"W, ALONG SAID LINE, A DISTANCE OF 560.21 FEET; THENCE NOI°18'16"E, A DISTANCE OF 634.23 FEET TO THE POINT OF BEGINNING.





SHEET 2 OF 2

<u>OWNER/APPLICANT:</u>

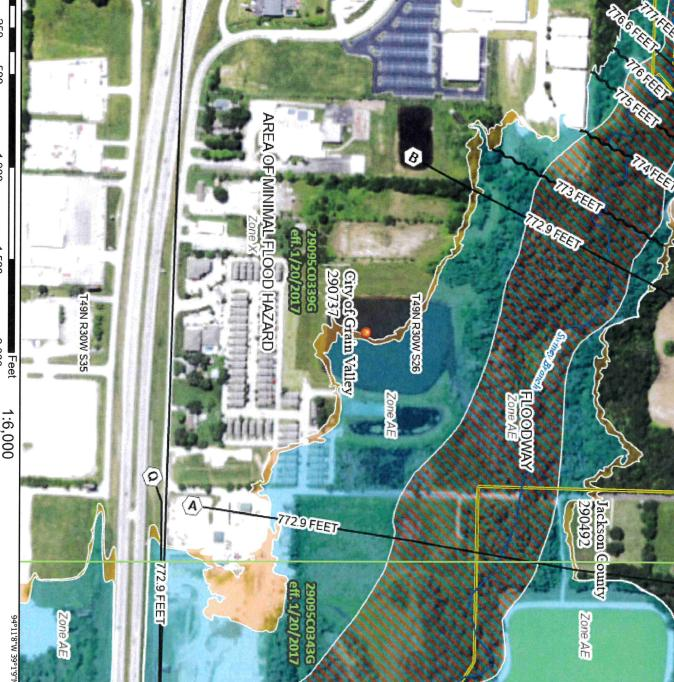
JAC D, LLC 6603 S. STILLHOUSE ROAD

OAK GROVE, MO 64075 DAVE SMITH

816-215-8294 dave@tandempaving.com



S FEMA



MAP PANELS FIRM panel number, and FIRM effective date. Map images for digital flood maps if it is not void as described below. The basemap shown complies with FEMA's basemap unmapped and unmodernized areas cannot be used for legend, scale bar, map creation date, community identifiers, become superseded by new data over time. was exported on 1/19/2023 at 3:58 PM and does not The flood hazard information is derived directly from the accuracy standards This map complies with FEMA's standards for the use of regulatory purposes OTHER Unmapped **Digital Data Available** Hydrographic Feature **Profile Baseline Coastal Transect Baseline** Jurisdiction Boundary No Digital Data Available

OTHER AREAS OF FLOOD HAZARD SEE FIS REPORT FOR DETAILED LEGEND AND INDEX MAP FOR FIRM PANEL LAYOUT HAZARD AREAS SPECIAL FLOOD Legend **OTHER AREAS** STRUCTURES | 1111111 Levee, Dike, or Floodwall authoritative NFHL web services provided by FEMA. This map elements do not appear: basemap imagery, flood zone labels, This map image is void if the one or more of the following map reflect changes or amendments subsequent to this date and time. The NFHL and effective information may change or GENERAL ę NO SCREEN Area of Minimal Flood Hazard Zone X 20.2 point selected by the user and does not represent an authoritative property location. The pin displayed on the map is an approximate - 513~ 17.5 Channel, Culvert, or Storm Sewer Limit of Study **Base Flood Elevation Line (BFE)** Coastal Transect Water Surface Elevation **Cross Sections with 1% Annual Chance** Area of Undetermined Flood Hazard Zone D Effective LOMRs Area with Flood Risk due to Levee Zone D Area with Reduced Flood Risk due to Chance Flood Hazard Zone X 0.2% Annual Chance Flood Hazard, Areas of 1% annual chance flood with average **Regulatory Floodway** Without Base Flood Elevation (BFE) Zone A, V, A99 Levee. See Notes. Zone X Future Conditions 1% Annual areas of less than one square mile Zone X depth less than one foot or with drainage With BFE or Depth Zone AE, AO, AH, VE, AR

2,000 Basemap: USGS National Map: Orthoimagery: Data refreshed October, 2020

0

250

500

1,000

1,500



BOA STAFF REPORT – AMENDMENT TO COMPREHENSIVE PLAN FUTURE LAND USE MAP CREEKSIDE VILLAGE 4th PLAT MARCH 13, 2023

PURPOSE:

The purpose of this request is to amend the future land use map titled "Preferred Land Use Plan" that is in the City's Comprehensive Plan from Single Family to Business Park (Industrial) on 11.44 acres. The applicant is Steven Warger. Mr. Warger is representing the property owner, JAC'D, LLC (Colby Vifquain). Mr. Vifquain owns ICON, a grading and construction company that specializes in excavation and land clearing services. ICON is a Grain Valley Business with offices on Harris Street. Tandem Paving is owned by David Smith and is located in Blue Springs. ICON and Tandem Paving have discussed relocating their businesses to this location if this request and the rezoing and development plan are approved.

BACKGROUND:

The Comprehensive Plan was last updated in August 2014. Section 400.335 (Amendments to Comprehensive Plan Future Land Use Map) in Chapter 400 (Zoning Regulations) of the City's Municipal Code outlines the process and criteria for review by the Planning and Zoning Commission.

The City's Comprehensive Plan contains a "Preferred Land Use Plan". The land use plan presents a vision of how the community will grow in the future and where future land uses will be located. This plan illustrates land use types such as single family, multi-family, commercial/retail, mixed use, and business park.

The Preferred Land Use Plan illustrates the approximate 12 acres referenced in the application as Single Family. This land use designation would comprise primarily with the zoning classification of District R-1 (Single Family Residential).

The City's Zoning Regulations includes a section that addresses the process and review criteria to amend the Comprehensive Plan Future Land Use Map.

After an application is filed with the required supporting documentation, the Planning and Zoning Commission must hold a public hearing to consider the proposed change. In determining whether the proposed amendment shall be approved, the Commission shall consider the following factors:

711 Main Street Grain Valley, MO 64029 816.847.6200 cityofgrainvalley.org

LIFE OUTSIDE THE LINES



Page 2, Staff Report Comprehensive Plan Future Land Use Map Amendment

- 1) Whether events after the Comprehensive Plan adoption have change the character and/or condition of the area to make the application acceptable; and
- 2) Whether the change is consistent with the goals and policies of the plan; and
- 3) Whether the public services and utilities are adequate to serve the proposed land use in the map amendment; and
- 4) The impacts of the potential costs and benefits derived by the community or area by the proposed change.

After the public hearing, the Commission shall approve or deny the application. The Commission's decision is forwarded to the Board of Aldermen as a recommendation for their review.

ANAYLSIS:

The proposed future land use map amendment illustrates the approximate 12 acres to be Business Park. JAC'D intends to develop the property as an industrial development. An application has also been filed to change the zoning of the property from R-1 (Single Family) to M-1P (Light Industrial – Planned Overlay District). The intent of the overlay district is to have an approved development plan that could guild the construction of four industrial structures that adequately proves off-street parking, landscaping and screening from the single-family residences to the south.

Regarding the four factors above, Staff finds the following:

- 1) Since the adoption of the Comprehensive Plan, the Federal Emergency Management Agency (FEMA) has studied this area and issued new FEMA maps in 2017. In the general area of the proposed map amendment, there is an area designated as Floodway which discourages any development within its boundaries. Another area shown is the 100-year flood area or floodway fringe, which permits development as long as the lowest basement floor elevation is one foot above the base flood elevation. Local governments frown on single family development occurring in this area but are encouraged when private investment in retail/office/industrial buildings are proposed.
- 2) The goals and policies of the types of businesses in the Business Park are to create jobs and provide an additional base of property and sales tax revenue. The proposed map amendment to Business Park promotes these goals and policies more than single family residential in the Comprehensive Plan.

711 Main Street Grain Valley, MO 64029 816.847.6200 cityofgrainvalley.org

LIFE OUTSIDE THE LINES



Page 3, Staff Report Comprehensive Plan Future Land Use Map Amendment

- 3) The property owner's development plan illustrates a private asphalt driveway to serve the four commercial buildings. The property owner will also install sanitary sewer and water extensions to serve this property and adjoining proposed lots. The property owner will construct the necessary stormwater management facilities, gas, communication, and electric service extensions required to serve the site.
- 4) This site has not been developed since the original Creekside Village was platted and constructed in 2007. The benefits outweigh the costs for the city since there will be revenue from property taxes and job creation whereas the new infrastructure will be installed by the developer and there should be little maintenance for several years. Other City services to be provided are snow removal and police protection.

PUBLIC INFORMATION AND PROCESS:

Public Notice was given in the Examiner and by letter to property owners of record with the County within 185 feet of the proposed future land use map amendment.

PLANNING AND ZONING COMMISSION: The Planning and Zoning Commission held a public hearing on February 8, 2023. The Commission voted unanimously to recommend approval to the BOA.

STAFF RECOMMENDATION:

Staff recommends approval to amend the Preferred Land Use Map in the City's Comprehensive Plan.

711 Main Street Grain Valley, MO 64029 816.847.6200

cityofgrainvalley.org

LIFE OUTSIDE THE LINES

| CITY OF GRAIN VALLEY BOARD OF ALDERMEN AGENDA ITEM | | | | | |
|---|---|-----------|--|--|--|
| MEETING DATE | 3/13/2023 | 3/13/2023 | | | |
| BILL NUMBER | B23-10 | | | | |
| AGENDA TITLE | AN ORDINANCE CHANGING THE ZONING ON APPROXIMATELY 4.83 ACRES FROM DISTRICT R-1 (SINGLE FAMILY RESIDENTIAL DISTRICT) TO R-1P (SINGLE FAMILY RESIDENTIAL DISTRICT – PLANNED OVERLAY DISTRICT) AND CHANGE THE ZONING ON APPROXIMATELY 11.44 ACRES FROM DISTRICT R-1 (SINGLE FAMILY RESIDENTIAL DISTRICT) TO DISTRICT M-1P (LIGHT INDUSTRIAL -PLANNED OVERLAY DISTRICT) AND APPROVAL OF PRELIMINARY DEVELOPMENT PLAN FOR CREEKSIDE VILLAGE 4 th PLAT | | | | |
| REQUESTING DEPARTMENT | COMMUNITY DEVELOPMENT DEPARTMENT | | | | |
| PRESENTER | MARK TROSEN, DIRECTOR | | | | |
| FISCAL INFORMATION | Cost as recommended: | N/A | | | |
| | Budget Line Item: | N/A | | | |
| | Balance Available N/A | | | | |
| | New Appropriation [] Yes [X] No Required: | | | | |
| PURPOSE | The proposed use of land for the R-1P is 51 single family residential lots. The proposed use of land for the M-1P will be four industrial buildings each containing 11,200 square feet. | | | | |
| BACKGROUND | The Preferred Land Use Map in the City's Comprehensive Plan illustrates this area to be Single Family. The applicant has also filed an application to amend the future land use map to designate the area to be M-1P to be Business Park so that it is consistent with the proposed Creekside Village 4 th Plat preliminary development plan. | | | | |
| SPECIAL NOTES | According to Section 400.200 of the City's zoning regulations, a Planned Overlay District shall provide latitude and flexibility in location of buildings, structures, open spaces, play areas, parking, roads, drives, variations in setback and yard requirements. | | | | |
| ANALYSIS | Please refer to Staff Repo | rt | | | |

| PUBLIC INFORMATION PROCESS | Public Notice was given in the Examiner as required by State Statute and property owners of record within 185 feet of the rezoning area were notified by letter. |
|---------------------------------------|---|
| BOARD OR COMMISSION RECOMMENDATION | The Planning and Zoning Commission held a public hearing on Wednesday, February 8, 2023. The Commission unanimously recommended approval on the rezoning and the preliminary development plan for Creekside Village 4 th Plat. |
| DEPARTMENT RECOMMENDATION | Staff Recommends Approval |
| REFERENCE DOCUMENTS ATTACHED | Ordinance, Rezoning Exhibit, Preliminary Development Plan, Staff Report, Aerial Map |

CITY OF GRAIN VALLEY STATE OF MISSOURI

BILL NO. <u>B23-10</u>

ORDINANCE NO. SECOND READING FIRST READING

March 13, 2023 (6-0)

AN ORDINANCE CHANGING THE ZONING ON APPROXIMATELY 4.83 ACRES FROM DISTRICT R-1 (SINGLE FAMILY RESIDENTIAL DISTRICT) TO R-1P (SINGLE FAMILY RESIDENTIAL DISTRICT – PLANNED OVERLAY DISTRICT) AND CHANGING THE ZONING ON APPROXIMATELY 11.44 ACRES FROM DISTRICT R-1 (SINGLE FAMILY RESIDENTIAL DISTRICT) TO M-1P (LIGHT INDUSTRIAL - PLANNED OVERLAY DISTRICT) AND APPROVAL OF PRELIMINARY DEVELOPMENT PLAN FOR CREEKSIDE VILLAGE 4th PLAT

WHEREAS, the Mayor and the Board of Aldermen are committed to the development of the City; and

WHEREAS, a public hearing was held on February 8, 2023 in which the Planning and Zoning Commission unanimously recommended approval of the zoning change to R-1P (Single Family Residential District – Planned Overlay District) on approximately 4.83 acres and zoning change to M-1P (Light Industrial District – Planned Overlay District on approximately 11.44 acres and approval of the Preliminary Development Plan for the Creekside Village 4th Plat; and

WHEREAS, a public hearing concerning said matter was held at the Grain Valley City Hall in Grain Valley, Missouri at the hour of 7:00 p.m. on March 13, 2023; and

WHEREAS, in reviewing the City's 2014 Comprehensive Plan, the proposed rezoning and preliminary development plan would be consistent with the character and intent of the long-range plan once the requested amendment is approved; and

WHEREAS, the Board of Aldermen of the City of Grain Valley, Missouri, has determined that it is desirable.

NOW THEREFORE, BE IT ORDAINED by the Board of Aldermen of the City of Grain Valley, Missouri as follows:

SECTION 1: The zoning for the property generally described below is hereby established as R-1P (Single Family Residential District – Planned Overlay District):

Legal Description: ALL THAT PART OF THE SOUTHWEST QUARTER OF THE SOUTHEAST QUARTER OF SECTION 26, TOWNSHIP 49 NORTH, RANGE 30 WEST OF THE FIFTH PRINCIPAL MERIDIAN, IN THE CITY OF GRAIN VALLEY, JACKSON COUNTY, MISSOURI, DESCRIBED AS FOLLOWS: COMMENCING AT THE NORTHWEST CORNER OF THE SOUTHWEST QUARTER OF THE SOUTHEAST QUARTER OF SAID SECTION 26; THENCE S88°50'31"E, ALONG THE NORTH LINE OF THE SOUTHWEST QUARTER OF THE SOUTHEAST QUARTER OF SAID SECTION 26, A DISTANCE OF 337.92 FEET; THENCE S01°18'16"W, A DISTANCE OF 223.13 FEET TO THE POINT OF BEGINNING OF THE TRACT OF LAND HEREIN TO BE DESCRIBED; THENCE S88°38'47"E, A DISTANCE OF

[B23-10]

109.88 FEET; THENCE EASTERLY ALONG A CURVE TO THE RIGHT HAVING AN INITIAL TANGENT BEARING OF N46°34'34"E AND A RADIUS OF 50.00 FEET, AN ARC DISTANCE OF 173.46 FEET; THENCE SOUTHWESTERLY ALONG A REVERSE CURVE TO THE LEFT HAVING A RADIUS OF 39.00 FEET, AN ARC DISTANCE OF 21.35 FEET; THENCE S88°39'52"E, A DISTANCE OF 73.84 FEET; THENCE S01°20'17"W, A DISTANCE OF 320.00 FEET; THENCE S88°39'43"E, A DISTANCE OF 313.91 FEET TO A POINT ON THE NORTHERLY LINE OF CREEKSIDE VILLAGE, A SUBDIVISION OF LAND IN THE CITY OF GRAIN VALLEY, JACKSON COUNTY, MISSOURI; THENCE S01°22'11"W, ALONG SAID LINE, A DISTANCE OF 130.00 FEET; THENCE S88°39'43"E, ALONG SAID LINE, A DISTANCE OF 21.72 FEET; THENCE S01°22'11"W, ALONG SAID LINE, A DISTANCE OF 21.72 FEET; THENCE S01°22'11"W, ALONG SAID LINE, A DISTANCE OF 89.88 FEET; THENCE N88°38'47"W, ALONG SAID LINE, A DISTANCE OF 560.21 FEET; THENCE N01°18'16"E, A DISTANCE OF 634.23 FEET TO THE POINT OF BEGINNING.

SECTION 2: The zoning for the property generally described below is hereby established as M-1P (Light Industrial District – Planned Overlay District):

Legal Description: ALL THAT PART OF THE SOUTHWEST QUARTER OF THE SOUTHEAST QUARTER OF SECTION 26, TOWNSHIP 49 NORTH, RANGE 30 WEST OF THE FIFTH PRINCIPAL MERIDIAN, IN THE CITY OF GRAIN VALLEY, JACKSON COUNTY, MISSOURI, DESCRIBED AS FOLLOWS: COMMENCING AT THE NORTHEAST CORNER OF THE SOUTHWEST QUARTER OF THE SOUTHEAST QUARTER OF SAID SECTION 26; THENCE N88°50'31"W, ALONG THE NORTH LINE OF THE SOUTHWEST QUARTER OF THE SOUTHEAST QUARTER OF SAID SECTION 26, A DISTANCE OF 40.59 FEET TO THE POINT OF BEGINNING OF THE TRACT OF LAND TO BE HEREIN DESCRIBED: THENCE S01°22'11"W, A DISTANCE OF 612.59 FEET TO A POINT ON THE NORTH LINE OF CREEKSIDE VILLAGE, A SUBDIVISION OF LAND IN THE CITY OF GRAIN VALLEY, MISSOURI; THENCE N88°39'43"W, ALONG THE NORTH LINE OF SAID CREEKSIDE VILLAGE, A DISTANCE OF 219.23 FEET; THENCE N01°22'11"E, ALONG SAID LINE, A DISTANCE OF 32.00 FEET; THENCE N88°39'43"W, ALONG SAID LINE, A DISTANCE OF 190.00 FEET; THENCE S01°22'11"W, ALONG SAID LINE, A DISTANCE OF 60.00 FEET; THENCE N88°39'43"W, A DISTANCE OF 313.91 FEET; THENCE N01°20'17"E, A DISTANCE OF 320.00 FEET; THENCE N88°39'52"W, A DISTANCE OF 73.84 FEET; THENCE NORTHEASTERLY ALONG A CURVE TO THE RIGHT HAVING AN INITIAL TANGENT BEARING OF N33°59'18"E AND A RADIUS OF 39.00 FEET, AN ARC DISTANCE OF 21.35 FEET; THENCE NORTHERLY ALONG A REVERSE CURVE TO THE LEFT HAVING A RADIUS OF 50.00 FEET, AN ARC DISTANCE OF 173.46 FEET; THENCE N88°38'47"W, A DISTANCE OF 109.88 FEET: THENCE N01°18'16"E. A DISTANCE OF 223.13 FEET TO A POINT ON THE NORTH LINE OF THE SOUTHWEST QUARTER OF THE SOUTHEAST QUARTER OF SAID SECTION 26; THENCE S88°50'31"E, ALONG THE NORTH LINE OF THE SOUTHWEST QUARTER OF THE SOUTHEAST QUARTER OF SAID SECTION 26, A DISTANCE OF 948.70 FEET TO THE POINT OF BEGINNING.

- **SECTION 3:** The Board of Aldermen approves the preliminary development plan for the Creekside Village 4th Plat.
- **SECTION 4:** This ordinance shall be in full force and effect from and after its passage by the Board of Aldermen and approval by the Mayor.

| Read two times and PASSED by the Board of Aldermen this | day of | , <u>2023,</u> the |
|---|--------|--------------------|
| aye and nay votes being recorded as follows: | | |

| ALDERMAN ARNOLD | ALDERMAN BASS | |
|------------------|------------------|--|
| ALDERMAN CLEAVER | ALDERMAN KNOX | |
| ALDERMAN MILLS | ALDERMAN SKINNER | |

Mayor _____ (in the event of a tie only)

Approved as to form:

Lauber Municipal Law City Attorney Mike Todd Mayor

ATTEST:

Jamie Logan City Clerk



BOA STAFF REPORT – REZONING AND PRELIMINARY DEVELOPMENT PLAN CREEKSIDE VILLAGE 4th PLAT MARCH 13, 2023

<u>ACTION</u>: JAC'D LLC is requesting a change of zoning on approximately 4.83 acres from District R-1 (Single Family Residential) to District R-1p (Single Family Residential District – Planned Overlay District) and change of zoning on approximately 11.44 acres from District R-1 (Single Family Residential) to District M-1p (light Industrial) District and approval of the preliminary development plan/plat for Creekside Village 4th Plat. JAC'D, LLC is Colby Vifquain. Mr. Vifquain owns ICON, a grading and construction company that specializes in excavation and land clearing services. ICON is a Grain Valley Business with offices on Harris Street. Tandem Paving is owned by David Smith and is in Blue Springs. ICON and Tandem Paving have discussed relocating their businesses to this location if this request and comprehensive Plan future land use map amendment is approved.

The development site is generally located less than a quarter of a mile north of NE McQuerry Road on the west side of S. Seymour Road.

<u>**CITY'S COMPREHENSIVE PLAN:</u>** The Preferred Land Use Map in the City's Comprehensive Plan illustrates the area requesting the change of zoning to District M-1p as Single Family residential. The proposed requested zoning to District R-1p is shown as Single Family. The property owner has also filed an application for a Comprehensive Plan Future Land Use Map Amendment to change the are requesting the zoning to District M-1p to the land use category, Business Park.</u>

BACKGROUND: Creekside Village to the south was platted in 2007 and zoned R-1p (Single Family Residential District-Planned Overlay District). The average dimension of the single family lots in this Creekside Village plat are 32 feet wide and 76 feet deep or 2,432 square feet. This plat also included private alley so that lots could access rear entry garages. The private alleys are the responsibility of the Creekside Homeowner Association.

Creekside Village 3rd Plat was recorded on October 12, 2022. This plat created three lots and tract A. The area of the 3rd Plat encompasses the proposed Creekside Village 4th Plat that will contain the proposed 51 single family lots and the one light industrial lot containing four buildings. Once Creekside Village 4th Plat is recorded, then Creekside Village 3rd Plat will be vacated.

<u>PURPOSE</u>: The applicant has filed an application that maintains the underlying zoning of R-1 (Single Family Residential) and M-1 (Light Industrial) but proposes an overlay zoning to a District "P". A Planned Overlay District shall be for the purpose of permitting and regulating the

711 Main Street Grain Valley, MO 64029 816.847.6200 cityofgrainvalley.org



PAGE 2 STAFF REPORT, CREEKSIDE VILLAGE 4th PLAT

zoning districts in the zoning regulations such as District R-1 (Single Family Residential) and M-1 (Light Industrial) but provide latitude and flexibility in location of buildings, structures, open spaces, parking, roads, drives, and variations in setbacks and yard requirements. The Planning and Zoning Commission shall consider each plan and make its recommendation to the Board of Aldermen, which shall then decide as to approval or disapproval of the plan.

<u>ANALYSIS</u>: The following are observations regarding the preliminary development plan for Creekside Village 4th Plat:

R-1P Single Family Residential – Planned Overlay District

- 1) The development will consist of 51 single family lots. The dimensions of the lot are 32 feet wide and 80 feet deep and 2,560 square feet. In District R-1, the minimum lot width is 65 feet, the minimum lot depth is 100 feet, and the minimum lot area is 7,000 square feet. The applicant is requesting flexibility in yard requirements.
- 2) The applicant is requesting variation in setback requirements. In District R-1, the front yard setback requirement is 25 feet, the rear yard setback is 30 feet, and the side yard setback is 8 feet. The applicant is requesting that the front and rear yard setbacks be 20 feet and the side yard setbacks be 3 feet.
- 3) The single-family houses will be 1,350 square feet more or less.
- 4) The development proposes the extension of NE Wolf Creek Road and NE Deer Creek Road to city standards to provide access to the proposed new lots. The development does not propose alleys.
- 5) The residential area will be developed in phases will approximately 32 units in phase one and 19 units in phase two.
- 6) The private pocket park will be maintained by the Homeowners Association and may include an amenity such as a gazebo or benches.

M-1 Light Industrial - Planned Overlay District

- The site has a floodplain and floodway designation. An application is being made for a CLOMR-F (Conditional Letter of Map Revision -Fill) to remove the floodplain designation by placing fill on the site per FEMA regulations. The area will be filled outside the floodway to an elevation 1 foot above the base floodplain elevation.
- 2) The large existing pond was a borrow area for neighboring development fill. This pond will be filled and eliminated.
- 3) The existing detention was designed for the entire development including the Creekside Village to the south and will be maintained in place.

711 Main Street Grain Valley, MO 64029 816.847.6200

cityofgrainvalley.org



PAGE 3 STAFF REPORT, CREEKSIDE VILLAGE 4th PLAT

- 4) There are wetlands designated on the site. The wetlands will be preserved or mitigated per Corp of Engineers requirements.
- 5) The development will consist of four buildings. Each building will be 11,200 square feet.
- 6) An asphalt driveway will provide access to the buildings from Seymour Road.
- 7) The ordinance requires the Planned District to be permanently screened from adjoining properties zoned for residential use by a wall, fence, or other suitable enclosure at least six (6) feet in height. The area adjacent to such a wall or fence shall be planted with trees and shrubs to form an ornamental screen and trees and shrubs shall be maintained by the property owner. The preliminary development plan illustrates a six-foot-tall solid screen fence with alternating white pine and swamp oak along the boundary with the proposed R-1p zoned area.

<u>STAFF RECOMMENDATION</u>: The change of zoning to District R-1p and proposed development plan of single-family residential development would be compatible and very similar to the development of Creekside Village to the south.


The change of zoning to M-1p and proposed development plan would be appropriate given this site is in the designated floodplain and significant investment is needed to develop the property. This investment will yield a benefit to the city in property taxes and jobs instead of vacant ground.


Staff recommends approval.

PLANNING AND ZONING COMMISSION: The Commission held a public hearing on February 8, 2023. The Commission unanimously recommends approval to the BOA.

711 Main Street Grain Valley, MO 64029 816.847.6200

cityofgrainvalley.org







PROPERTY DESCRIPTION (OVERALL)

CONTAINING 708,721 SQUARE FEET OR 16.27 ACRES


ALL THAT PART OF THE SOUTHWEST QUARTER OF THE SOUTHEAST QUARTER OF SECTION 26, TOWNSHIP 49 NORTH, RANGE 30 WEST OF THE FIFTH PRINCIPAL MERIDIAN, IN THE CITY OF GRAIN VALLEY, JACKSON COUNTY, MISSOURI, DESCRIBED AS FOLLOWS: COMMENCING AT THE NORTHEAST CORNER OF THE SOUTHWEST QUARTER OF THE SOUTHEAST QUARTER OF SAID SECTION 26; THENCE N88°50'31"W, ALONG THE NORTH LINE OF THE SOUTHWEST QUARTER OF THE SOUTHEAST QUARTER OF SAID SECTION 26, A DISTANCE OF 40.59 FEET TO THE POINT OF BEGINNING OF THE TRACT OF LAND TO BE HEREIN DESCRIBED; THENCE SOI°22'11"W, A DISTANCE OF 612.59 FEET TO A POINT ON THE NORTH LINE OF CREEKSIDE VILLAGE, A SUBDIVISION OF LAND IN THE CITY OF GRAIN VALLEY, MISSOURI; THENCE N88°39'43"W, ALONG THE NORTH LINE OF SAID CREEKSIDE VILLAGE, A DISTANCE OF 219.23 FEET; THENCE NOI°22'11"E, ALONG SAID LINE, A DISTANCE OF 32.00 FEET; THENCE N88°39'43"W, ALONG SAID LINE, A DISTANCE OF 190.00 FEET; THENCE SOI°22'11"W, ALONG SAID LINE, A DISTANCE OF 190.00 FEET; THENCE S88°39'43"E, ALONG SAID LINE, A DISTANCE OF 21.72 FEET; THENCE S01°22'11"W, ALONG SAID LINE, A DISTANCE OF 89.88 FEET; THENCE N88°38'47"W, ALONG SAID LINE, A DISTANCE OF 560.21 FEET TO THE NORTHWEST CORNER OF SAID CREEKSIDE VILLAGE; THENCE NOI°18'16"E, A DISTANCE OF 857.35 WARD DEVELOPMENT & FEET TO A POINT ON THE NORTH LINE OF THE SOUTHWEST QUARTER OF THE SOUTHEAST QUARTER OF SAID SECTION 26; THENCE S88°50'31"E, ALONG THE NORTH LINE OF THE SOUTHWEST QUARTER OF THE SOUTHEAST QUARTER OF SAID SECTION 26, A DISTANCE OF 948.70 FEET TO THE POINT OF BEGINNING.


PROPERTY DESCRIPTION (M-1P ZONING) CONTAINING 498,326 SQUARE FEET OR 11.44 ACRES

ALL THAT PART OF THE SOUTHWEST QUARTER OF THE SOUTHEAST QUARTER OF SECTION 26, TOWNSHIP 49 NORTH, RANGE 30 WEST OF THE FIFTH PRINCIPAL MERIDIAN, IN THE CITY OF GRAIN VALLEY, JACKSON COUNTY, MISSOURI, DESCRIBED AS FOLLOWS: COMMENCING AT THE NORTHEAST CORNER OF THE SOUTHWEST QUARTER OF THE SOUTHEAST QUARTER OF SAID SECTION 26, THENCE N88°50'31"W, ALONG THE NORTH LINE OF THE SOUTHWEST QUARTER OF THE SOUTHEAST QUARTER OF SAID SECTION 26, A DISTANCE OF 40.59 FEET TO THE POINT OF BEGINNING OF THE TRACT OF LAND TO BE HEREIN DESCRIBED; THENCE SOI°22'11"W, A DISTANCE OF 612.59 FEET TO A POINT ON THE NORTH LINE OF CREEKSIDE VILLAGE, A SUBDIVISION OF LAND IN THE CITY OF GRAIN VALLEY, MISSOURI; THENCE N88°39'43"W, ALONG THE NORTH LINE OF SAID CREEKSIDE VILLAGE, A DISTANCE OF 219.23 FEET; THENCE NOIº22'11"E, ALONG SAID LINE, A DISTANCE OF 32.00 FEET; THENCE N88°39'43"W, ALONG SAID LINE, A DISTANCE OF 190.00 FEET; THENCE S01°22'11"W, ALONG SAID LINE, A DISTANCE OF 60.00 FEET; THENCE N88°39'43"W, A DISTANCE OF 313.91 FEET; THENCE NO1°20'17"E, A DISTANCE OF 320.00 FEET; THENCE N88°39'52"W, A DISTANCE OF 73.84 FEET; THENCE NORTHEASTERLY ALONG A CURVE TO THE RIGHT HAVING AN INITIAL TANGENT BEARING OF N33*59 18"E AND A RADIUS OF 39.00 FEET, AN ARC -DISTANCE OF 21.35 FEET; THENCE NORTHERLY ALONG A REVERSE CURVE TO THE LEFT HAVING A RADIUS OF 50.00 FEET, AN ARC DISTANCE OF 173.46 FEET; THENCE N88°38'47"W, A DISTANCE OF 109.88 FEET; THENCE NOI°18'16"E, A DISTANCE OF 223.13 FEET TO A POINT ON THE NORTH LINE OF THE SOUTHWEST QUARTER OF THE SOUTHEAST QUARTER OF SAID SECTION 26; THENCE S88°50'31"E, ALONG THE NORTH LINE OF THE SOUTHWEST QUARTER OF THE SOUTHEAST QUARTER OF SAID SECTION 26, A DISTANCE OF 948.70 FEET TO THE POINT OF BEGINNING.

PROPERTY DESCRIPTION (R-1P ZONING) CONTAINING 210,395 SQUARE FEET OR 4.83 ACRES

ALL THAT PART OF THE SOUTHWEST QUARTER OF THE SOUTHEAST QUARTER OF SECTION 26, TOWNSHIP 49 NORTH, RANGE 30 WEST OF THE FIFTH PRINCIPAL MERIDIAN, IN THE CITY OF GRAIN VALLEY, JACKSON COUNTY, MISSOURI, DESCRIBED AS FOLLOWS: COMMENCING AT THE NORTHWEST CORNER OF THE SOUTHWEST QUARTER OF THE SOUTHEAST QUARTER OF SAID SECTION 26; THENCE S88°50'31"E, ALONG THE NORTH LINE OF THE SOUTHWEST QUARTER OF THE SOUTHEAST QUARTER OF SAID SECTION 26, A DISTANCE OF 337.92 FEET; THENCE SOI°18'16"W, A DISTANCE OF 223.13 FEET TO THE POINT OF BEGINNING OF THE TRACT OF LAND HEREIN TO BE DESCRIBED; THENCE S88°38'47"E, A DISTANCE OF 109.88 FEET: THENCE EASTERLY ALONG A CURVE TO THE RIGHT HAVING AN INITIAL TANGENT BEARING OF N46°34'34"E AND A RADIUS OF 50.00 FEET, AN ARC DISTANCE OF 173.46 FEET; THENCE SOUTHWESTERLY ALONG A REVERSE CURVE TO THE LEFT HAVING A RADIUS OF 39.00 FEET, AN ARC DISTANCE OF 21.35 FEET; THENCE S88°39'52"E, A DISTANCE OF 73.84 FEET; THENCE S01°20'17"W, A DISTANCE OF 320.00 FEET: THENCE S88°39'43"E, A DISTANCE OF 313.91 FEET TO A POINT ON THE NORTHERLY LINE OF CREEKSIDE VILLAGE, A SUBDIVISION OF LAND IN THE CITY OF GRAIN VALLEY, JACKSON COUNTY, MISSOURI; THENCE SO1°22'11"W, ALONG SAID LINE, A DISTANCE OF 130.00 FEET; THENCE S88°39'43"E, ALONG SAID LINE, A DISTANCE OF 21.72 FEET; THENCE S01°22'11"W, ALONG SAID LINE, A DISTANCE OF 89.88 FEET; THENCE N88°38'47"W, ALONG SAID LINE, A DISTANCE OF 560.21 FEET; THENCE NOI°18'16"E, A DISTANCE OF 634.23 FEET TO THE POINT OF BEGINNING.





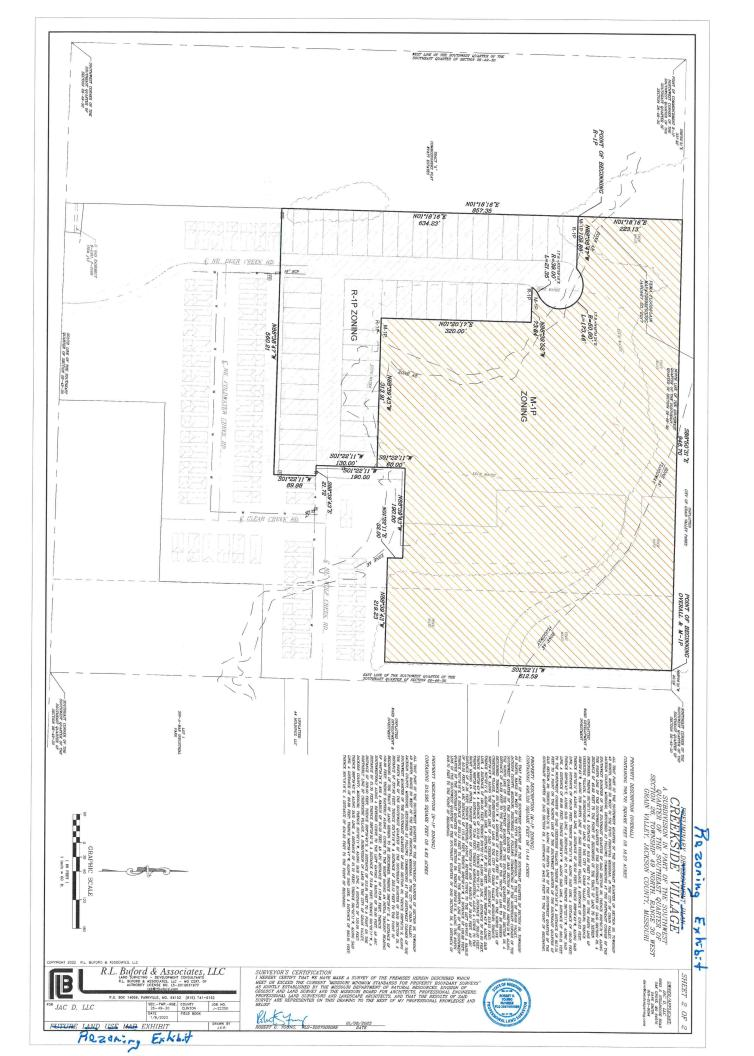
SHEET 2 OF 2

<u>OWNER/APPLICANT:</u>

JAC D, LLC 6603 S. STILLHOUSE ROAD

OAK GROVE, MO 64075 DAVE SMITH

816-215-8294 dave@tandempaving.com









Annual Report for Grain Valley's Stormwater Management Program MoDNR MS4 Permit Compliance

Prepared for the Mayor and Board of Aldermen – March 27, 2023 By: City Engineer Richard Tuttle, P.E.

- 1. Major Control Measure 1-Public Education and Outreach
 - Erosion Control checks were completed weekly and contractors were provided instruction on proper methods of control methods and consequences for failure to comply.
 - Discussions were held with HOA Board members about proper maintenance of stormwater treatment areas.
 - The City's website received 48 hits on the stormwater page.
 - The annual City wide cleanup event had 45 pickups for seniors and 183 cars during the drop off resulting 7 dumpsters filled with trash and 2 dumpsters with metal recycling.
 - City participation in the MARC Household Hazardous Waste collection resulted in 150 Grain Valley residents and 20,000 pounds of waste collected.
 - City staff conducted dry weather screenings at 36 outfalls looking for illicit discharges of pollutants. No pollutants were found.
 - The dry weather screening included several HOA owned and maintained stormwater treatment areas. No citations were issued.
 - The annual Public Works event was well attended with an estimate of 140 residents attending. Papa Murphys donated 56 pizzas for the event. Public Works Equipment and stormwater dos and don'ts were displayed with information provided to the public about stormwater pollution.
- 2. Major Control Measure 2-Public Involvement and Participation
 - In addition to the events discussed above in MCM1, the City's Revised Stormwater Management Plan was presented to the BOA during a public Hearing and put on the City's website for comment. No comments were received.
 - The City's webpage and Facebook site are monitored for comments or concerns about the City's stormwater management. None were received during 2022.
 - Telephone calls and in person inquires were received, investigated and solved.
 - Rosewood Hills HOA held a BMP clean up with 10 residents attending.

711 Main Street Grain Valley, MO 64029 816.847.6200

cityofgrainvalley.org



- 3. Major Control Measure 3-Best Management Practices (BMPs)
 - The City's stormwater mapping was updated to add new facilities and stormwater outlets.
 - Section 705 of the Code of Ordinances was modified to provide ways to deal with illicit discharges.
 - A standard operating procedure and check list were developed to find and track illicit discharges. No illicit discharges were detected during 2022.
 - During 2022 36 outlets were screened during dry weather to check for illicit discharges and proper maintenance. 10 of the dry weather screenings were conducted in industrial and commercial areas of the City.
- 4. Major Control Measure 4-Construction Site Runoff Control
 - Existing Sections 405, 501 and 705 of the Code of Ordinances were modified to provide better definitions for erosion control, duties of HOAs, contractors and property owners. These sections now also provide enforcement and a method for the City to correct.
 - City staff conducted weekly erosion control inspections of all construction sites. An average of 150 inspections were conducted weekly.
 - All plans for new developments were reviewed for proper BMPs and erosion control during construction.
 - All erosion control complaints were resolved within 48 hours.
 - Erosion control inspections resulted in 40 warnings issued and 12 sites were shut down until they were brought into compliance.
- 5. Major Control Measure 5-Post Construction Stormwater Management for Development and Re-Development
 - Sections 405 and 501 of the Code of Ordinances were amended to provide the requirements for maintenance of private stormwater systems and the ability of the City to correct if the owner does not correct.
 - Privately owned BMPs were identified using the Jackson County Parcel Viewer and 15 were inspected as part of the annual dry weather screening. All BMPs were in compliance.
- 6. Major Control Method 6-Pollution Prevention/Good House Keeping Measures for Municipal Operations
 - During weekly staff meetings at Public Works on April 27th, June 8th, July 27th and December 14th storm water and erosion control were discussed and proper procedures emphasized.

711 Main Street Grain Valley, MO 64029 816.847.6200

cityofgrainvalley.org



- Near the first of each month PW staff conducted checks of all facilities. No waste was noted during these inspections, however, procedures are in place to handle in case a spill or pollutants are discovered.
- All City vehicles are washed off-site and any hazardous waste is stored in a covered area and disposed of by contract or at the annual household hazardous waste event.

711 Main Street Grain Valley, MO 64029 816.847.6200

cityofgrainvalley.org